Blyth Neighbourhood Plan

Non-designated Heritage Assets Background Paper

November 2023

Contents

1.	Introduc	ction	3
2.	Heritage	e Assets in Blyth	4
3.	Method	ology for the identification of non-designated heritage assets	8
4.	Conclus	ion and next steps	11
Apper	ndix 1	All assets assessed	12
Apper	ıdix 2	Individual asset assessments	66

1. Introduction

- 1.1 Heritage assets may be designated or non-designated. Designated heritage assets are: World Heritage Sites, scheduled monuments, listed buildings, protected wreck sites, registered parks and gardens, registered battlefields and conservation areas. They are all designated under provisions in legislation.
- 1.2 Not all assets are designated in the same way. For example, conservation areas are designated locally by the local planning authority, whereas the Secretary of State is responsible for designating listed buildings and scheduled monuments. There are also sites, monuments, buildings, places, areas and landscapes that do not meet the criteria for formal designation, but which are locally valued due to their heritage interest and merit consideration in planning. These are called non-designated heritage assets.
- 1.3 Non-designated heritage assets may be identified in different ways: through local heritage lists, the local plan, conservation area appraisals and reviews, and decision-making on planning applications, but importantly also through the development of neighbourhood plans. Because neighbourhood plans may establish policies for the development and use of land in a neighbourhood, therefore becoming part of the development plan for the area, they may also usefully include the development of a policy which sets out how proposals affecting non-designated heritage assets on a list will be considered, and consideration of which buildings and sites might merit inclusion on a local heritage list. The National Planning Policy Framework supports the identification on non-designated heritage assets to help recognise local distinctiveness and character and to ensure these values are taken into account when changes affecting the historic environment are proposed.
- 1.4 The purpose of this background paper is to explain the process which will lead to the proposed inclusion of non-designated heritage assets within the Blyth Neighbourhood Plan. It provides background to the rich heritage of Blyth and explains the methodology for the identification of non-designated heritage assets.
- 1.5 Blyth Town Council are inviting comments on the buildings and structures that have been identified as possible allocation as non-designated heritage assets. Comments will inform the preparation of a pre-submission draft plan on which there will be further consultation. Comments can be submitted in the following ways:
 - Completing an online form at www.blythtowncouncil.org.uk/neighbourhood-plan-consultation.php;
 - Email to: info@blythtowncouncil.org.uk; or
 - Write to: Blyth Town Council, Arms Evertyne House, Quay Road, Blyth, NE24 2AS.
- 1.1 Comments must be received by Wednesday the 31st of January 2024.

2. Heritage Assets in Blyth

2.1 Blyth has a rich and varied history. The port of Blyth dates from the 12th century but the development of the modern town only began in the first quarter of the 18th century. The main industries which helped the town prosper were coal mining and ship building, with the salt trade, fishing and the railways also playing an important role. As a result, the town has many designated and non-designated heritage assets.

Designated heritage assets

2.2 The national heritage list for England¹ identifies that there are 36 listed buildings within the parish, of which one is grade II*, the others are grade II. In addition, there are two scheduled monuments and three conservation areas (Bondicar Terrace, Central and Blyth Heritage). See table 1 and figure 1.

Table 1 - Extract from the National Heritage List for England

Title	Grade	Location
Listed buildings		
CHURCH OF ST CUTHBERT	II*	CHURCH OF ST CUTHBERT PLESSEY ROAD
THE WALLAW CINEMA	П	THE WALLAW CINEMA
FORT ON BLYTH LINKS	П	FORT ON BLYTH LINKS LINKS ROAD
GATE PIER AT ENTRANCE TO LINK	П	GATE PIER AT ENTRANCE TO LINK HOUSE
HOUSE FARM		FARM LINKS ROAD
11, BATH TERRACE	П	11 BATH TERRACE
13, BATH TERRACE	П	13 BATH TERRACE
KINGS HEAD HOTEL	П	KINGS HEAD HOTEL BRIDGE STREET
HARBOUR COMMISSIONERS	П	HARBOUR COMMISSIONERS OFFICES BRIDGE
OFFICES		STREET
PAIR OF CHAPELS IN COWPEN	П	PAIR OF CHAPELS IN COWPEN CEMETERY
CEMETERY		COWPEN ROAD
WAR MEMORIAL TO WEST OF	П	WAR MEMORIAL TO WEST OF JUNCTION
JUNCTION WITH BRIARDALE ROAD		WITH BRIARDALE ROAD COWPEN ROAD
WATTS AND ENGLISH HEADSTONE	П	WATTS AND ENGLISH HEADSTONE 8 METRES
8 METRES SOUTH OF ST		SOUTH OF ST CUTHBERT'S CHURCH HALL
CUTHBERT'S CHURCH HALL		PLESSEY ROAD
HOUSE 10 METRES NORTH OF ST	П	HOUSE 10 METRES NORTH OF ST MARY'S
MARY'S CHURCH		CHURCH WANLEY STREET
BLYTH UNITED REFORMED	П	BLYTH UNITED REFORMED CHURCH
CHURCH		WATERLOO ROAD
FRONT GARDEN WALLS TO	П	FRONT GARDEN WALLS TO NUMBERS 4 AND
NUMBERS 4 AND 6		6 WENSLEYDALE TERRACE
LOW HORTON FARMHOUSE	П	LOW HORTON FARMHOUSE HORTON
GATES AND SCREEN WALL AT	Ш	GATES AND SCREEN WALL AT ENTRANCE TO
ENTRANCE TO COWPEN CEMETERY		COWPEN CEMETERY COWPEN ROAD
FYNES MEMORIAL IN COWPEN	Ш	FYNES MEMORIAL IN COWPEN CEMETERY 75
CEMETERY, 75 METRES SOUTH		METRES SOUTH EAST OF CEMETERY CHAPELS
EAST OF CEMETERY CHAPELS		COWPEN ROAD

¹ https://historicengland.org.uk/listing/the-list/

Title	Grade	Location
STRAUGHAM TOMB, 6 METRES	П	STRAUGHAM TOMB 6 METRES WEST OF ST
WEST OF ST CUTHBERT'S CHURCH		CUTHBERT'S CHURCH HALL PLESSEY ROAD
HALL		
CHURCH OF ST MARY	II	CHURCH OF ST MARY WANLEY STREET
CHURCH OF OUR LADY AND ST	П	CHURCH OF OUR LADY AND ST WILFRED
WILFRED		WATERLOO ROAD
4 AND 6, WENSLEYDALE TERRACE	II	4 AND 6 WENSLEYDALE TERRACE
PUBLIC LAVATORY, OUTBUILDING	П	PUBLIC LAVATORY OUTBUILDING AND
AND ENCLOSING WALLS, TO EAST		ENCLOSING WALLS TO EAST OF LINK HOUSE
OF LINK HOUSE		LINKS ROAD
WAR MEMORIAL IN MINERS	II	WAR MEMORIAL IN MINERS WELFARE PARK
WELFARE PARK		NEW DELAVAL
LLOYDS BANK	П	LLOYDS BANK BRIDGE STREET
GROTTO, 100 METRES SOUTH OF	II	GROTTO 100 METRES SOUTH OF BEBSIDE
BEBSIDE NORTH FARM		NORTH FARM A 193 BEBSIDE
CHURCH OF ST MARY	П	CHURCH OF ST MARY HORTON
2 DEFENCE ELECTRIC LIGHT	II	2 DEFENCE ELECTRIC LIGHT EMPLACEMENTS
EMPLACEMENTS TO EAST OF LINK		TO EAST OF LINK HOUSE LINKS ROAD
HOUSE		
5-10, BATH TERRACE	П	5-10 BATH TERRACE
12, BATH TERRACE	П	12 BATH TERRACE
HIGH LIGHT (LIGHTHOUSE	II	HIGH LIGHT (LIGHTHOUSE ATTACHED TO
ATTACHED TO REAR WING OF		REAR WING OF NUMBER 8) BATH TERRACE
NUMBER 8)		(BACK LANE)
BOATHOUSE TAVERN	II	BOATHOUSE TAVERN BRIDGE STREET
POLICE STATION	II	POLICE STATION BRIDGE STREET
FORMER ROCKET HOUSE	П	FORMER ROCKET HOUSE BATH TERRACE
Roman Catholic Church of St	Ш	Roman Catholic Church of St Cuthbert
Cuthbert		Cowpen Road Cowpen
Blyth Submariners' War Memorial	П	Blyth Cemetery
Blyth First World War Memorial	П	Ridley Park, Park View
Scheduled Monuments		
Coastal Artillery Battery on Blyth		Blyth Northumberland
Links		
Gloucester Lodge Heavy Anti-		Seaton Valley Northumberland
Aircraft Battery		

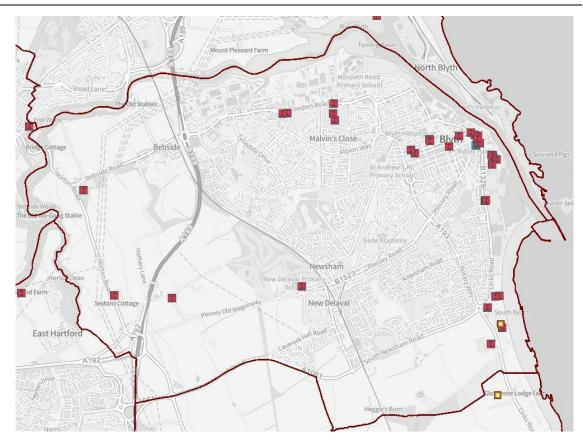


Figure 1 - location of designated heritage assets

Non-designated heritage assets

- 2.3 The former Blyth Valley Borough Council developed and adopted a local list as part of the now superseded Blyth Local Plan (1999). The locally listed buildings identified within the plan were:
 - 62 to 64 Bridge Street
 - The Steamboat Inn, 87 Bridge Street (not included on the historic environment record)
 - Oddfellows Arms, 91 Bridge Street
 - Old Vicarage, 99 Bridge Street (demolished)
 - 1 to 4 Bath Terrace
 - 14 to 17 Bath Terrace
 - Customs House, 32 Ridley Street
 - Warehouse, 30 Ridley Street/ 8 Tate Street
 - St Cuthberts Church Hall, Plessey Road
 - 79 Waterloo Road
 - Beulah House, Bondicar Terrace
 - YMCA, Bondicar Terrace
 - Fairholme, 46 Marine Terrace
 - Coquetdale House, 48 Marine Terrace
 - Dinsdale House, Marine Terrace
 - 72 Middleton Street
 - 76 Middleton Street
 - Chest Clinic, 78 Middleton Street
 - 43 Waterloo Road
 - 41 Waterloo Road
 - 37/39 Waterloo Road

- 31/35 Waterloo Road
- 27/29 Waterloo Road
- 21/25 Waterloo Road
- 1/7 Waterloo Road/ 2/12 Union Street
- 18 Bridge Street (Former Hedley Youngs Store)
- 1 to 9 Beaconsfield Street (Former Thomas Knight Memorial Hospital) (demolished)
- 7 Bridge Street
- Library, 20 Bridge Street
- Barclays Bank, 22 Bridge Street
- Northern Gas, 24 Bridge Street
- 35/39 Bridge Street
- Midland Bank, 29 to 31 Bridge Street
- 23/27 Bridge Street
- Post Office, 21 Bridge Street
- Bonded Warehouse, Sussex Street
- 2 to 6 Sussex Street/ 4 Plessey Road
- Presbytery, Church of Our Lady and St Wilfred, Waterloo Road
- St Wilfrid's Infant School, Arthur Street
- Buffalo Community Centre, Regent Street
- Blyth and District Social Club Workingmen's Institute, Keelman's Terrace (demolished)
- Herron's Jewellers, 66 Regent Street
- The Pullman, 42 Regent Street
- Blyth and Tyne, 38 Regent Street.
- 2.4 During 2014/15 the town council undertook some initial work to update the local list, however this was not competed.
- 2.5 The Historic Environment Record (HER) for the area, is held by Northumberland County Council. Access to a shortened version is available on the Keys to the Past website² and Heritage Gateway³. In addition to the designated heritage assets in Blyth Parish, there are currently 398 entries on the HER, which include sites, monuments and findspots. The entries included on the Northumberland HER are included in appendix 1 (note there are some duplicates, and the HER also includes some designated assets).

² https://keystothepast.info/

³ https://www.heritagegateway.org.uk/gateway/

3. Methodology for the identification of non-designated heritage assets

3.1 The approach of the identification of non-designated heritage assets, based on sound evidence and criteria delivers a consistent and accountable way of recognising assets to the benefit of good planning for the area and of owners, developers and others wishing to understand local context fully. It also provides clarity on the location of the assets and what it is about them that is significant. The legitimacy and weight within the planning system of local heritage lists is increased when the list has been prepared in accordance with defined selection criteria and has been subject to consultation. This methodology has been informed by guidance prepared by Historic England⁴.



Figure 2 - stages in the identification of non-designated heritage assets

Stage 1: Identifying potential non-designated heritage assets

- 3.2 The Historic England guidance highlights the importance of early engagement to inform the preparation of a local heritage list to raise awareness and encourage community and wider stakeholder involvement. Early engagement on the scope of the neighbourhood plan took place during June and July 2022, there was support for the identification of non-designated heritage assets within the neighbourhood plan.
- 3.3 The starting point for the identification of non-designated heritage assets was the Northumberland Historic Environment Record, the local list included within the now superseded Blyth Valley Local Plan, initial work undertaken by the town council in 2014/15 and consideration of additional assets proposed through the early engagement (see appendix 1) as well is sites that have blue commemorative heritage plaques⁵.

Stage 2: Assessment of potential non-designated heritage assets

3.4 The first part of the assessment was an initial filtering exercise to remove assets which were already nationally designated or those which are proposed for identification as local green space within the neighbourhood plan.

⁴ https://historicengland.org.uk/images-books/publications/local-heritage-listing-advice-note-7/heag301-local-heritage-listing/

⁵ https://www.blythtowncouncil.org.uk/commemorative-plaques

3.5 The assessment criteria (table 2) were identified – the criteria were informed by the Historic England guidance. These criteria were then applied to the list of potential assets and reviewed by a small working group. To inform the initial assessment, engagement is currently taking place on this draft background paper. This included notification of owners of the assets proposed for designation (where known).

Table 2 - Assessment criteria

Criterion	Explanation
Asset type	Although local heritage lists have long been developed successfully for buildings, all heritage asset types, including monuments, sites, places, areas, parks, gardens and designed landscapes may be considered for inclusion.
Age	The age of an asset may be an important criterion, and the age range can be adjusted to take into account distinctive local characteristics or building traditions.
Rarity	Appropriate for all assets, as judged against local characteristics.
Aesthetic value	The intrinsic design and aesthetic value of an asset relating to local and/or national styles, materials, construction and craft techniques, or any other distinctive local characteristics.
Group value	Groupings of assets with a clear visual design or historic relationship.
Archaeological interest	Evidence of past human activity in the locality, which may be in the form of buried remains, but may also be revealed in the structure of buildings or in a designed landscape, for instance. Heritage assets with archaeological interest are primary sources of evidence about the substance and evolution of places, and of the people and cultures that made them.
Historical association	A significant historical association of local or national note, including links to important local figures, may enhance the significance of a heritage asset. Blue Plaque and similar schemes may be relevant. Social and communal interest may be regarded as a sub-set of historic interest but has special value in local listing. Also relates to places perceived as a source of local identity, distinctiveness, social interaction and coherence, contributing to the 'collective memory' of a place.
Landmark Status	An asset with strong communal or historical associations, or because it has especially striking aesthetic value, may be singled out as a landmark within the local scene.

Stage 3: Feedback – pre-submission neighbourhood plan

3.6 The pre-submission neighbourhood plan would then propose the identification of non-designated heritage assets. Through consultation on the plan, the town council will seek further feedback on the proposed designations.

Stage 4: Submission neighbourhood plan

3.7 Responses received to the consultation on the pre-submission draft neighbourhood plan will be considered and will inform the preparation of the submission plan, which will be subject to a further six-week public consultation organised by Northumberland County Council.

Stage 5: Examination/referendum/adoption

3.8 Following the submission of the neighbourhood plan, it will then be examined by an independent examiner. The examiner will review the evidence base for the plan – including

whether there is evidence to justify the identification of non-designated heritage assets. Once the plan passes examination it will then go to referendum and will be formally 'made' by Northumberland County Council.

4. Conclusion and next steps

- 4.1 This background paper explains the process which will led to the proposed identification of non-designated heritage assets within the Blyth Neighbourhood Plan. It defines the methodology that has been used in the assessments. All the assets that have been assessed for inclusion are identified in appendix 1 this provides a brief explanation of the reasons why an asset has or has not been proposed to be included in the pre-submission draft neighbourhood plan. The full assessments of the proposed non-designated heritage assets are included in appendix 2.
- 4.2 Responses received to this consultation will inform the preparation of a pre-submission draft neighbourhood plan that will be subject to further consultation.

Appendix 1 All assets assessed

			ype o	of ass	et	Darianatad			Sigi	nifica	nce			Proposed	
Ref	Name	Building	Structure	Site/ area	Other	Designated heritage asset	Age	Rarity	Aesthetic	Group	Archaeology	Historic Ass	Landmark	as non- designated heritage asset	Comments
		1	1	1	Ass	sets included i	n the	Nor	thun	berl	and I	listo	ric E	nvironment Re	
1	Air raid shelter				✓	х	x	x	x	x	x	х	x	X	Potential location of former air raid shelter, not visible, no additional information regarding significance.
2	Air raid shelters				✓	х	х	х	х	х	х	Х	х	х	Duplicate entry
3	Alkali Works				✓	х	х	х	х	х	х	х	х	х	Location of former alkali works, not visible, no additional information regarding significance.
4	Anti-Aircraft Battery			✓		✓								х	Part of scheduled monument (coastal artillery battery). Proposed for designation as LGS
5	Anti-tank obstacles, South Beach					✓								×	Part of scheduled monument (coastal artillery battery). Within a wider area proposed for designation as LGS (Blyth Links and Beach Gardens)
6	Arrow Head				✓	х	х	х	х	х	х	х	х	х	Find spot - no additional information regarding significance.
7	<u>Aynewick</u>			✓		х	x	х	х	x	х	х	х	х	Potential location of former village, not visible, no additional information regarding significance.
8	Ballast Crane				✓	х	x	х	х	x	х	х	х	х	Potential location of former ballast crane, not visible, no additional information regarding significance.

		Ty	pe o	f ass	et	Designated			Sign	nifica	nce			Proposed	
Ref	Name	Building	Structure	Site/ area	Other	Designated heritage asset	Age	Rarity	Aesthetic	Group	Archaeology	Historic Ass	Landmark	as non- designated heritage asset	Comments
9	Ballast Quay				✓	x	x	х	x	x	x	х	x	х	Potential location of former ballast quay, not visible, no additional information regarding significance.
10	Barclays Bank, Bridge Street, Blyth	✓				х	√	х	✓	х	х	х	✓	√	A prominent building within the Blyth Central Conservation Area which contributes to the historic street scene. Included in the former BVBC local list.
11	Barrage Balloon Mooring				✓	х	x	х	x	x	x	х	x	Х	Potential location of former barrage balloon mooring, not visible, no additional information regarding significance.
12	Beach Bandstand, Blyth		√			х	✓	✓	√	х	х	✓	√	✓	A coastal landmark which forms an important part of Beach Gardens. Dating from 1929.
13	<u>Beacons</u>				√	х	х	х	х	х	х	х	х	Х	Potential location, not visible, no additional information regarding significance.
14	<u>Bebside</u>			√		х	х	х	х	х	х	х	х	х	Potential location of former shrunken village, not visible, no additional information regarding significance.
15	Bebside Mill				✓	х	х	х	х	х	х	х	х	х	Within a wider area proposed for designation as LGS (Halfpenny Woods) – one of the reasons for the proposed designation is that the wider area includes several entries on the HER.
16	Bebside Old Hall				✓	х	х	х	х	х	х	х	х	х	Potential location, not visible, no additional information regarding significance.

			ype o	f ass	et	B	Significance							Proposed	
Ref	Name	Building	Structure	Site/ area	Other	Designated heritage asset	Age	Rarity	Aesthetic	Group	Archaeology	Historic Ass	Landmark	as non- designated heritage asset	Comments
17	Bebside Old Hall grotto		✓			✓								х	Grade II listed
18	Bebside Quarry				√	x	х	х	х	х	х	х	х	x	Within a wider area proposed for designation as LGS (Halfpenny Woods) – one of the reasons for the proposed designation is that the wider area includes several entries on the HER.
19	Bebside Viaduct		~			х	√	x	х	x	x	✓	~	✓	An important local landmark originally built by the Bedlington Coal Company therefore it has significant historical associations.
20	Bebside Well				√	х	х	х	х	х	х	x	х	х	Within a wider area proposed for designation as LGS (Halfpenny Woods) – one of the reasons for the proposed designation is that the wider area includes several entries on the HER.
21	Bebside medieval field system			~		х	х	x	х	x	x	х	x	х	Although an example of medieval field system not considered sufficient to justify identification as non-designated heritage asset.
22	Bedlington Ironworks				√	х	х	х	х	х	х	х	х	х	Location of former ironworks, not visible, no additional information regarding significance.
23	Beulah House, No 123 Bondicarr Terrace, Blyth	✓				х	✓	х	✓	✓	х	✓	х	✓	Important historical association through its use as a maternity hospital. Important to the character of the conservation area. A good example of a late Victorian Villa. Included in the former BVBC local list.

		Ту	/pe o	f ass	et	Danismatad			Sign	nifica	nce			Proposed	
Ref	Name	Building	Structure	Site/ area	Other	Designated heritage asset	Age	Rarity	Aesthetic	Group	Archaeology	Historic Ass	Landmark	as non- designated heritage asset	Comments
24	Blockhouse to rear of Lookout, Link House Battery/Blyth Coastal Defence Battery		✓			√								x	Grade II listed and scheduled monument
25	<u>Blyth</u>			✓		х	х	х	х	х	х	х	х	Х	Entry relates to the whole of the town.
26	Blyth Chapel		✓			√								Х	Part of the site of Church of St Cuthbert which is grade II* listed.
27	Blyth Civic Centre	✓				х	✓	х	х	х	х	✓	✓	✓	Former Cowpen and Crofton Miners Welfare and a local landmark building.
28	Blyth Coastal Defence Battery		√			✓								Х	Grade II listed and scheduled monument
29	Blyth Column Submariners War Memorial, Blyth Cemetery, Blyth		√			√								х	Grade II listed
30	Blyth Ferry				✓	х	х	х	х	х	х	х	х	Х	Not visible, no additional information regarding significance.
31	Blyth Harbour			√		х	х	х	х	х	х	х	х	х	Entry relates to the whole harbour – more appropriate to identify buildings/ structures within it.
32	Blyth Lock Up House				✓	х	х	х	х	х	х	х	х	х	Not visible/ location unknown, no additional information regarding significance.

	Type of asset			et	Designated			Sigr	nifica	nce			Proposed		
Ref	Name	Building	Structure	Site/ area	Other	Designated heritage asset	√ge	Rarity	Aesthetic	Group	Archaeology	Historic Ass	Landmark	as non- designated heritage asset	Comments
33	Blyth Railway Station				✓	х	х	х	х	х	х	х	х	х	Not visible, no additional information regarding significance.
34	Blyth Station				√	х	х	х	х	х	х	х	х	х	Not visible, no additional information regarding significance.
35	Blyth United Reformed Church	✓				✓								х	Grade II listed.
36	Blyth Waterworks				√	х	х	x	х	х	х	х	х	х	Within a wider area proposed for designation as LGS (Meggies Burn) – one of the reasons for the proposed designation is that the wider area includes two entries on the HER.
37	Blyth and District Social Club, Keelman's Terrace, Blyth				✓	x	х	х	х	х	х	х	х	х	Former social club, now demolished.
38	Blyth and Tyne Railway			~		х	x	x	x	x	x	х	x	х	Entry relates to the whole railway – more appropriate to identify buildings/ structures along it.
39	Blyth and Tyne Railway			✓		х	х	х	х	х	х	х	х	Х	Duplicate entry.
40	Blyth and Tyne, Regent Street, Blyth	√				х	√	х	√	х	х	√	х	√	Purpose built public house, named after the Blyth and Tyne Railway. Attractive building which retains much of its original appearance. Included on the former BVBC local list.
41	Blyth harbour defence post		✓				✓	✓	х	х	х	✓	х	✓	Surviving WWII defence post.

		Ty	/pe c	of ass	et	Danimatad			Sigr	nifica	nce			Proposed	
Ref	Name	Building	Structure	Site/ area	Other	Designated heritage asset	əgk	Rarity	Aesthetic	Group	Archaeology	Historic Ass	Landmark	as non- designated heritage asset	Comments
42	Blyth submerged forest			✓		х	х	х	х	х	х	х	х	х	Not visible, no additional information regarding significance.
43	Boat House				√	х	х	х	х	х	х	х	х	Х	Not visible, no additional information regarding significance.
44	Boathouse Tavern	✓				✓								Х	Grade II listed
45	Boer War Memorial, Ridley Park, Blyth		✓			х	√	x	x	x	x	✓	x	√	Memorial to the 6 local servicemen who lost their lives in the Second Boer War.
46	Bomb craters				√	х	х	х	х	х	х	х	х	Х	Not visible, no additional information regarding significance.
47	<u>Brewery</u>				√	х	х	х	х	х	х	х	х	х	Not visible, no additional information regarding significance.
48	Brewery				✓	х	Х	х	Х	х	х	Х	х	Х	Duplicate entry
49	Brick Fields near Horton			✓		х	х	х	х	х	х	х	х	Х	Not visible, no additional information regarding significance.
50	Brickfield			✓		х	х	х	х	х	х	х	х	х	Not visible, no additional information regarding significance.
51	<u>Brickfield</u>			✓		х	х	х	х	х	х	х	х	Х	Duplicate entry
52	Bronze Age Axe				✓	х	х	х	х	х	х	х	х	х	Find spot - no additional information regarding significance.

		Ty	ype c	f ass	et	D			Sign	nifica	nce			Proposed	
Ref	Name	Building	Structure	Site/ area	Other	Designated heritage asset	Age	Rarity	Aesthetic	Group	Archaeology	Historic Ass	Landmark	as non- designated heritage asset	Comments
53	Bronze Age dagger				✓	х	х	х	х	х	х	х	х	х	Find spot - no additional information regarding significance.
54	Buffalo Community Centre, Regent Centre, Blyth	✓				х	√	х	√	х	х	✓	√	√	A landmark building in which an important community association has developed. Included on the former BVBC local list.
55	Buffalow Inn				✓	х	x	х	х	x	x	х	x	х	Not visible, no additional information regarding significance – assumed linked to previous entry (Buffalo Community Centre)
56	Building north of Harbour Offices, Quay Road, Blyth	✓				х	✓	х	х	x	x	✓	x	√	Former shipping agents office/ part of the coastguard station. A rare survivor of the maritime history of the town.
57	Building remains at Bebside Hall				√	х	х	х	х	х	х	х	х	Х	Not visible, no additional information regarding significance.
58	Cambois Ford			✓		х	x	x	x	x	x	х	x	х	Within a wider area proposed for designation as LGS (south of the River Blyth, east of Halfpenny Woods) – one of the reasons for the proposed designation is that the wider area includes HER entry
59	Central Methodist Church				✓	х	х	х	х	х	х	х	х	х	Not visible, no additional information regarding significance.
60	Channels partly excavated at Park Farm, Newsham				✓	х	х	х	х	х	х	х	х	х	Not visible, no additional information regarding significance.

		Ty	ype o	f ass	et	B			Sign	nifica	nce			Proposed	
Ref	Name	Building	Structure	Site/ area	Other	Designated heritage asset	Age	Rarity	Aesthetic	Group	Archaeology	Historic Ass	Landmark	as non- designated heritage asset	Comments
61	Chapel of Ease and associated buildings, Links Road, Blyth	✓				x	✓	✓	✓	x	х	✓	✓	✓	Two chapels for use by different denominations, probably built in the 1880s. A group of Chapel of Rest buildings possessing historic and architectural value, very prominent in the street-scene.
62	Church of Our Lady and St Wilfrid	✓				√								x	Grade II listed
63	Church of St Cuthbert		✓			✓								х	Grade II* listed
64	Church of St Mary	✓				✓								Х	Grade II listed
65	Claypole Field Brickworks			√		х	х	х	х	х	х	х	х	×	Not visible, no additional information regarding significance.
66	<u>Coal Staithes</u>				✓	х	х	х	х	х	х	х	х	х	Not visible, no additional information regarding significance.
67	Coal Staithes				✓	х	х	х	Х	х	х	х	х	Х	Duplicate entry
68	Coaling Berths				✓	х	х	х	х	х	х	х	х	х	Not visible, no additional information regarding significance.
69	Coaling Quay			√		х	х	х	х	х	х	х	х	Х	Not visible, no additional information regarding significance.
70	Coaling Quay, Cowpen			✓		х	х	х	Х	х	Х	х	х	Х	Duplicate entry

		Ty	ype o	of ass	et	B			Sigi	nifica	nce			Proposed	
Ref	Name	Building	Structure	Site/ area	Other	Designated heritage asset	Age	Rarity	Aesthetic	Group	Archaeology	Historic Ass	Landmark	as non- designated heritage asset	Comments
71	Commercial Inn				✓	х	х	х	х	х	х	х	х	Х	Not visible, no additional information regarding significance.
72	Concrete building with observation post				✓	х	x	х	х	х	х	x	х	х	Not visible, no additional information regarding significance.
73	Coquetdale House, Marine Terrace, Blyth	✓				х	✓	х	✓	√	х	√	х	✓	This and the neighbouring house of Fairholme, Marine Terrace, Blyth are some of the more detached houses that were constructed for the increasing well-off professionals of Blyth at the turn of the 20th century. Included on the former BVBC local list.
74	Cowpen			✓		х	х	х	х	х	х	х	х	Х	Not visible (deserted settlement), no additional information regarding significance.
75	Cowpen Cemetery chapels	✓				✓	х	х	х	х	х	х	х	Х	Grade II listed
76	Cowpen Coal Mine			✓		x	х	х	х	x	х	х	х	х	Within a wider area proposed for designation as LGS (Isabella Heap) – one of the reasons for the proposed designation is that the wider area includes HER entries
77	Cowpen Colliery			✓		х	х	х	х	х	х	х	х	х	Duplicate entry
78	Cowpen Colliery, Pit A			✓		х	х	х	х	х	х	х	х	х	Within a wider area proposed for designation as LGS (Isabella Heap) – one of the reasons for the proposed designation is that the wider area includes HER entries

		Ty	pe o	f ass	et	Designated			Sigi	nifica	nce			Proposed	
Ref	Name	Building	Structure	Site/ area	Other	Designated heritage asset	Age	Rarity	Aesthetic	Group	Archaeology	Historic Ass	Landmark	as non- designated heritage asset	Comments
79	Cowpen Colliery, Pit B			✓		x	x	x	x	x	х	х	х	х	Within a wider area proposed for designation as LGS (Isabella Heap) – one of the reasons for the proposed designation is that the wider area includes HER entries.
80	Cowpen Dry Docks			√		х	х	х	х	х	х	х	х	×	Not visible area redeveloped.
81	Cowpen Hall				✓	х	х	х	х	х	х	х	х	Х	Not visible, no additional information regarding significance.
82	Cowpen Mill				✓	х	х	х	х	х	х	х	х	×	Not visible, no additional information regarding significance.
83	Cowpen North Farm			✓		х	х	х	х	х	х	х	х	х	Not visible, no additional information regarding significance.
84	Cowpen Quay			√		х	х	х	х	х	х	х	х	Х	Not visible, no additional information regarding significance.
85	Cowpen South Farm			√		х	х	х	х	х	х	х	х	×	Not visible, no additional information regarding significance.
86	Cowpen Square				√	х	х	х	х	х	х	х	х	х	Not visible, no additional information regarding significance.
87	<u>Crane</u>				√	х	х	х	х	х	х	х	х	х	Not visible, no additional information regarding significance.
88	Crofton Mill			√		х	х	х	х	х	х	х	х	x	Not visible, no additional information regarding significance.

		Ту	pe o	fass	et	Designated			Sigr	nifica	nce			Proposed	
Ref	Name	Building	Structure	Site/ area	Other	Designated heritage asset	Age	Rarity	Aesthetic	Group	Archaeology	Historic Ass	Landmark	as non- designated heritage asset	Comments
89	Crofton Mill			✓		х	х	х	х	х	х	х	х	X	Duplicate entry
90	Crofton Mill Colliery			√		x	х	х	х	х	х	х	х	х	Within a wider area proposed for designation as LGS (Crofton Field) – one of the reasons for the proposed designation is that the wider area includes HER entries.
91	<u>Cropmark</u>				✓	х	х	х	х	х	х	х	х	х	Not visible, no additional information regarding significance.
92	<u>Cropmarks</u>				✓	х	Х	х	х	Х	х	х	х	Х	Duplicate entry
93	<u>Cropmarks</u>				✓	х	Х	х	х	х	х	х	х	Х	Duplicate entry
94	<u>Cropmarks</u>				✓	х	Х	х	х	х	х	Х	х	Х	Duplicate entry
95	Crown Carpets, Croft Road, Blyth	✓				х	√	x	√	х	x	√	x	√	Originally part of the Cowpen and Croft Cooperative, an attractive early 20 th century commercial building.
96	Cuddy's Wheel			√		x	х	х	х	х	х	х	х	x	Within a wider area proposed for designation as LGS (Halfpenny Woods) – one of the reasons for the proposed designation is that the wider area includes HER entries.
97	Custom's House			√		х	х	x	x	х	x	х	х	х	Nothing visible at the site now. Linked to next entry.

		Ту	pe o	f ass	et	Designated			Sigi	nifica	nce			Proposed	
Ref	Name	Building	Structure	Site/ area	Other	Designated heritage asset	Age	Rarity	Aesthetic	Group	Archaeology	Historic Ass	Landmark	as non- designated heritage asset	Comments
98	Customs House, Ridley Street, Blyth	✓				x	✓	x	✓	x	х	✓	✓	√	A key building (including the adjoining Old Chandlery) within the conservation area. Included on the former BVBC local list. Customs men are known to have been at the harbour as early as 1673.
99	Defence Lights		✓			✓								X	Grade II listed and scheduled monument.
100	<u>Delaval Colliery</u>			√		x	х	х	х	х	x	х	х	×	Within a wider area proposed for designation as LGS (Golf Course) – one of the reasons for the proposed designation is that the wider area includes HER entries.
101	<u>Dinsdale House,</u> <u>Marine Terrace,</u> <u>Blyth</u>	✓				x	✓	х	√	x	х	✓	х	√	An elaborate house built in 1899 set in its own grounds at the end of Marine Terrace. It was built as a private family home for the Thompson Family (of `Red Stamp' Stores well known in the North East until 1972). A well-built detached property, which makes a positive contribution to the street-scene. Included on the former BVBC local list.
102	Ditch and pit excavated at Cowpen				✓	х	х	х	х	х	х	х	х	х	Former watercourse. Not visible, no additional information regarding significance.
103	<u>Drift Mine</u>				✓	х	х	х	x	х	х	х	х	х	Within a wider area proposed for designation as LGS (Halfpenny Woods) – one of the reasons for the proposed designation is that the wider area includes this HER entry.

				f ass	et	Designated			Sigr	nifica	nce			Proposed	
Ref	Name	Building	Structure	Site/ area	Other	Designated heritage asset	Age	Rarity	Aesthetic	Group	Archaeology	Historic Ass	Landmark	as non- designated heritage asset	Comments
104	<u>Dry Dock</u>				✓									Х	Duplicate entry
105	Dunn Cow Inn				✓	х	x	x	x	х	х	x	х	х	Former inn. Not visible, no additional information regarding significance.
106	Emergency water supply tanks				✓	х	х	х	х	х	х	х	х	Х	Not visible, no additional information regarding significance.
107	<u>Enclosure</u>			✓		х	х	х	х	х	х	х	х	х	Not visible, no additional information regarding significance.
108	Engine House	✓				✓								Х	Grade II listed and scheduled monument
109	English Presbyterian Chapel, Blyth	✓				√								х	Grade II listed
110	Excavated features at Cowpen				✓	х	х	х	х	х	х	х	х	х	Watercourse, no additional information regarding significance.
111	Fairholme, Marine Terrace, Blyth	✓				х	√	х	√	х	х	х	x	√	One of a number of detached houses built as part of the overall terrace. A building possessing some historic value, retaining much of its original appearance. Included on the former BVBC local list.
112	Features of uncertain date, Blyth				✓	х	х	х	х	х	х	х	х	х	Gully, no additional information regarding significance.

		Ту	pe o	f ass	et	Designated			Sigr	nifica	nce			Proposed	
Ref	Name	Building	Structure	Site/ area	Other	Designated heritage asset	Age	Rarity	Aesthetic	Group	Archaeology	Historic Ass	Landmark	as non- designated heritage asset	Comments
113	First World War practice trench 650m ENE of Seaton Red House Farm				✓	х	х	х	х	х	х	х	х	х	Levelled, no additional information regarding significance.
114	Fishery at Blume				✓	х	х	х	х	х	х	х	х	х	Nothing visible on site, no additional information regarding significance.
115	Flint core from Trench 26, Park Farm, Newsham				√	х	х	х	х	х	х	х	х	х	Nothing visible on site, no additional information regarding significance.
116	Ford across Meggie's Burn				✓	x	х	х	х	х	х	х	х	x	Within a wider area proposed for designation as LGS (Maggie's Burn) – one of the reasons for the proposed designation is that the wider area includes HER entries.
117	Ford across burn				✓	х	х	х	х	х	х	Х	х	Х	Duplicate entry
118	Ford across burn				✓	х	х	х	х	х	х	Х	х	Х	Duplicate entry
119	Former Rocket House, Blyth	✓				✓								Х	Grade II listed
120	Former colliery reservoir				✓	х	х	х	х	х	х	х	х	х	Nothing visible on site (developed), no additional information regarding significance.
121	Former field boundary south of Laverock Hall Road, Blyth				√	x	х	х	х	х	х	х	х	x	Nothing visible on site, no additional information regarding significance.

		Ту	pe o	f ass	et	Designated			Sigr	nifica	nce			Proposed	
Ref	Name	Building	Structure	Site/ area	Other	Designated heritage asset	Age	Rarity	Aesthetic	Group	Archaeology	Historic Ass	Landmark	as non- designated heritage asset	Comments
122	Former gatehouse to Cowpen cemetery, Cowpen Road, Blyth	\				✓								х	Grade II listed
123	Freehold Street				√	х	х	х	х	х	х	х	х	Х	Nothing visible on site, no additional information regarding significance.
124	Fynes Memorial		✓			✓								X	Grade II listed
125	Garden Walls		✓			✓								Х	Grade II listed
126	<u>Gasometer</u>				✓	х	х	х	х	х	х	х	х	Х	Nothing visible on site, no additional information regarding significance.
127	Gate pier at Link House Farm		✓			✓								Х	Grade II listed
128	<u>Gates</u>		✓			✓								Х	Grade II listed
129	Gazebo at Dinsdale House, Marine Terrace, Blyth				✓	х	х	х	х	х	х	х	х	х	Nothing visible on site, no additional information regarding significance.
130	Gun emplacements, Link House Battery		✓			√								x	Grade II listed

		Ty	pe o	f ass	et	Designated			Sign	nifica	nce			Proposed	
Ref	Name	Building	Structure	Site/ area	Other	Designated heritage asset	√ge	Rarity	4esthetic	Group	Archaeology	Historic Ass	Landmark	as non- designated heritage asset	Comments
131	HBSC, Nos 29 to 31 Bridge Street, Blyth	✓				x	✓	х	✓	х	х	√	х	√	Pair of pleasant, well proportioned, classical style bright red brick-built buildings that have subtle details. Included on the former BVBC local list.
132	Half Moon Inn				✓	х	х	х	х	х	х	х	х	Х	Nothing visible on site, no additional information regarding significance.
133	<u>Hall</u>				✓	х	х	х	х	х	х	х	х	х	Nothing visible on site, no additional information regarding significance.
134	Harbour Commissioner's Office	✓				√								х	Grade II listed
135	Harpoon Shop				✓	х	х	х	х	х	х	х	х	х	Nothing visible on site, no additional information regarding significance.
136	Hawthorn Well				✓	х	х	х	х	х	х	х	х	х	Nothing visible on site, no additional information regarding significance.
137	<u>Heathery</u> <u>Turnpike</u>				✓	х	х	х	х	х	х	х	х	х	Nothing visible on site, no additional information regarding significance.
138	Herron's Jewellers, Regent Street, Blyth	✓				x	√	✓	√	х	х	√	✓	~	A mid-19th century shop building. It has an original shopfront of about 1870 and is a very attractive and rare survival. Included on the former BVBC local list.
139	High House Farm, Bebside	✓					х	х	х	х	х	х	х	Х	Former farm buildings, no additional information available regarding significance.
140	<u>High Light</u>		✓			✓								Х	Grade II listed

		Ту	/pe o	f ass	et	Danismatad			Sigr	nifica	nce			Proposed	
Ref	Name	Building	Structure	Site/ area	Other	Designated heritage asset	Age	Rarity	Aesthetic	Group	Archaeology	Historic Ass	Landmark	as non- designated heritage asset	Comments
141	Horton				✓	х	х	х	х	х	х	х	х	х	Nothing visible on site, no additional information regarding significance.
142	Horton Bridge		√			х	х	х	х	х	х	x	х	х	Bridge over the A189 – not considered to be of historical interest
143	Horton Castle				✓	х	х	х	Х	х	х	Х	х	Х	Demolished, nothing visible.
144	Horton camp				✓	х	х	х	Х	х	х	Х	х	Х	Demolished, nothing visible.
145	<u>House</u>	✓				✓								Х	Grade II listed
146	Humford Mill				✓	х	х	х	х	х	х	х	х	Х	Nothing visible on site, no additional information regarding significance.
147	Humford former village				✓	х	х	х	х	х	х	х	х	Х	Nothing visible on site, no additional information regarding significance.
148	Infectious Diseases Hospital, Cowpen				✓	х	х	х	x	х	х	x	х	х	Nothing visible on site, no additional information regarding significance.
149	Iron Age round house at West Blyth				✓	х	х	х	х	х	х	х	х	х	Nothing visible on site, no additional information regarding significance.
150	Irregular feature, Cowpen				✓	х	х	х	х	х	х	х	х	х	Nothing visible on site, no additional information regarding significance.

		Ту	/pe o	f ass	et	Designated			Sigr	nifica	nce			Proposed	
Ref	Name	Building	Structure	Site/ area	Other	Designated heritage asset	Age	Rarity	Aesthetic	Group	Archaeology	Historic Ass	Landmark	as non- designated heritage asset	Comments
151	Keelman's House, Summers Street, Blyth	✓				х	√	х	√	х	х	√	х	√	A former warehouse/commercial building dated 1913, now flats. It is a rather plain, but substantial early 20th century commercial building, making a positive contribution to the streetscene.
152	Keelmen's Row				✓	х	х	х	х	х	х	х	х	Х	Nothing visible on site, no additional information regarding significance.
153	King's Head Hotel	✓				✓	х	х	х	х	х	Х	х	Х	Grade II listed
154	Kitty Brewster Farm Prisoner of War Camp				√	x	x	x	x	x	x	x	x	x	Within a wider area proposed for designation as LGS (South of the River Blyth, east of Halfpenny Woods) – one of the reasons for the proposed designation is that the wider area includes HER entries.
155	Level crossing near The Willow Tree Inn		✓			х	х	х	х	х	х	х	х	х	Level crossing – not considered to be of historical interest
156	Level crossing, Newsham		✓			х	х	х	х	х	х	х	х	х	Level crossing – not considered to be of historical interest
157	<u>Library, Bridge</u> <u>Street, Blyth</u>	✓				x	✓	х	✓	х	х	✓	✓	✓	First shown by the later 19th century Ordnance Survey mapping of the area. It was originally built as Mechanics Institute and is an ornamental and distinctive building located in a prominent location. Included on former BVBC local list.

		Ty	/pe o	f ass	et	Danismatad			Sigr	nifica	nce			Proposed	
Ref	Name	Building	Structure	Site/ area	Other	Designated heritage asset	Age	Rarity	Aesthetic	Group	Archaeology	Historic Ass	Landmark	as non- designated heritage asset	Comments
158	<u>Lifeboat House,</u> <u>South Harbour,</u> <u>Blyth</u>				✓	х	x	х	x	х	х	x	х	X	Nothing visible on site, no additional information regarding significance.
159	Lifeboat Station, Quay Road, Blyth	~				х	✓	x	x	x	x	✓	x	✓	Heritage significance derives from its historical interest as a functional building within the historic port.
160	<u>Lighthouse</u>				√	х	х	х	х	х	х	х	х	Х	Nothing visible on site, no additional information regarding significance.
161	<u>Lime Kiln</u>				√	х	х	х	х	х	х	х	х	х	Nothing visible on site, no additional information regarding significance.
162	Linear feature at Park Farm, Newsham				✓	х	х	х	х	х	х	х	х	х	Nothing visible on site, no additional information regarding significance.
163	<u>Link House</u>	✓				✓								Х	Grade II listed
164	Link House Camp				√	х	х	х	х	х	х	х	х	х	Nothing visible on site, no additional information regarding significance.
165	Link House Farm				✓	х	х	х	х	х	х	х	х	х	Nothing visible on site, no additional information regarding significance.
166	<u>Links House</u> <u>Brewery</u>				✓	х	х	х	х	х	х	х	х	х	Nothing visible on site, no additional information regarding significance.
167	Lloyds Bank	✓				✓								X	Grade II listed

		Ty	/pe c	of ass	et	Dasismatad			Sigr	nifica	nce			Proposed	
Ref	Name	Building	Structure	Site/ area	Other	Designated heritage asset	Age	Rarity	Aesthetic	Group	Archaeology	Historic Ass	Landmark	as non- designated heritage asset	Comments
168	Lookout, Link House Battery/Blyth Coastal Defence Battery	✓				✓								х	Grade II listed and scheduled monument
	Lordship of Newsham				√	х	х	х	х	х	х	х	х	х	Nothing visible on site, no additional information regarding significance.
169	Low Horton Farmhouse	✓				✓								Х	Grade II listed
170	Low Newsham, Blyth				√	х	х	х	х	х	х	х	х	Х	Rebuilt, no additional information regarding significance.
171	Low Yard				✓	х	х	х	х	х	х	х	х	Х	Nothing visible on site, no additional information regarding significance.
172	Magazine, Link House Battery	✓				✓								Х	Scheduled monument
173	Marlow Lodge (formerly Thoroton Hotel), Marlow Street, Blyth	✓				х	✓	x	√	х	х	√	x	✓	Located on the corner of Marlow Street and Renwick Road, this building dates to the 1880s or 1890s. It is an attractive, well-built building located in a prominent location.
174	Medieval Blyth				✓	х	х	х	х	х	х	х	х	Х	Relates to a wider area.
175	Methodist Chapel (Primitive), Blyth				✓	х	х	х	х	х	х	х	х	х	Nothing visible on site, no additional information regarding significance.

				of ass	et	Danismatad			Sigr	nifica	nce			Proposed	ed		
Ref	Name	Building	Structure	Site/ area	Other	Designated heritage asset	Age	Rarity	Aesthetic	Group	Archaeology	Historic Ass	Landmark	as non- designated heritage asset	Comments		
176	Methodist Church				√	х	х	х	х	х	x	x	х	Х	Nothing visible on site, no additional information regarding significance.		
177	Methodist Church, New Delaval				✓	х	х	x	х	х	х	х	х	х	Nothing visible on site, no additional information regarding significance.		
178	Milepost on railway		✓			х	х	х	х	х	х	х	х	х	No additional information regarding significance.		
179	Milepost on railway		✓			х	х	х	х	х	х	х	х	Х	No additional information regarding significance.		
180	Milepost on railway		✓			х	х	х	х	х	х	х	х	Х	No additional information regarding significance.		
181	Milepost on the Blyth-Newcastle road, Horton Farm		✓			х	х	х	х	х	х	х	x	х	No additional information regarding significance.		
182	Milestone on road		✓			х	х	х	х	х	х	х	х	Х	No additional information regarding significance.		
183	Mooring posts by the River Blyth				✓	х	х	х	х	х	х	х	х	Х	Nothing visible on site, no additional information regarding significance.		
184	Mound south of the site of Bebside Colliery				✓	х	х	х	х	х	х	х	х	х	Nothing visible on site, no additional information regarding significance.		

			/pe o	f ass	et	Designated			Sign	nifica	nce			Proposed	
Ref	Name	Building	Structure	Site/ area	Other	Designated heritage asset	Age	Rarity	Aesthetic	Group	Archaeology	Historic Ass	Landmark	as non- designated heritage asset	Comments
185	Narrow ridge and furrow south of the site of Bebside Colliery.				✓	x	х	х	х	х	х	х	x	х	No additional information regarding significance.
186	National School				✓	х	х	х	х	х	х	х	х	Х	Nothing visible on site, no additional information regarding significance.
187	Nesham Quarry				√	x	x	х	х	х	х	х	х	×	Within a wider area proposed for designation as LGS (Meggie's Burn) – one of the reasons for the proposed designation is that the wider area includes HER entries.
188	New Delaval Colliery and brickworks				✓	x	х	х	х	х	х	х	х	х	Within a wider area proposed for designation as LGS — one of the reasons for the proposed designation is that the wider area includes HER entries.
189	New Delaval worker's village				✓	х	х	х	х	х	х	х	х	х	Within a wider area proposed for designation as LGS (Golf Course) – one of the reasons for the proposed designation is that the wider area includes HER entries.
190	<u>Newsham</u>				✓	х	х	х	х	х	х	х	х	Х	Nothing visible on site, no additional information regarding significance.
191	Newsham Colliery				✓	х	х	х	х	х	х	х	x	х	Within a wider area proposed for designation as LGS (Crofton Field) – one of the reasons for the proposed designation is that the wider area includes HER entries.

			ype c	of ass	et	Danismatad			Sign	nifica	nce			Proposed	
Ref	Name	Building	Structure	Site/ area	Other	Designated heritage asset	Age	Rarity	Aesthetic	Group	Archaeology	Historic Ass	Landmark	as non- designated heritage asset	Comments
192	Newsham North Farm farmhouse				✓	х	х	х	х	х	х	х	х	Х	Nothing visible on site, no additional information regarding significance.
193	Newsham Pottery				√	х	х	х	х	х	х	х	х	х	Nothing visible on site, no additional information regarding significance.
194	Newsham South Farm 1 farmstead				✓	х	х	х	х	х	х	х	х	Х	Nothing visible on site, no additional information regarding significance.
195	Newsham South Farm 2 farmstead				✓	х	х	х	х	х	х	х	х	х	Nothing visible on site, no additional information regarding significance.
196	Newsham South Farm farmstead	√				x	x	x	x	x	x	x	x	x	HER entry states Newsham South Farm is first shown by the Ordnance Survey second edition mapping of later 19th century date. This appears to have replaced the Low Newsham farmhouse. It appears to have been constructed as part of a major reorganisation of this part of the Ridley Estate and has an identical plan to the nearby Low Newsham, Blyth farmstead at this time.
197	Newsham Station	✓				х	✓	✓	х	х	х	√	х	√	This building is the last physical remnant of the railway station in Newsham, built as the station masters house.
198	No 10 Park View, Blyth	✓				х	✓	х	х	х	х	✓	х	✓	A distinctive building in a prominent street corner plot opposite Ridley Park.
199	No 11 Bath Terrace	✓				✓								Х	Grade II listed

			/pe c	of ass	et	Designated			Sigr	nifica	nce			Proposed	
Ref	Name	Building	Structure	Site/ area	Other	Designated heritage asset	Age	Rarity	Aesthetic	Group	Archaeology	Historic Ass	Landmark	as non- designated heritage asset	Comments
200	No 12 Bath Terrace	✓				✓								×	Grade II listed
201	No 12 Bridge Street, Blyth	✓				x	✓	x	√	х	х	√	✓	√	Incorrect number – should be 18 Bridge Street. Former Hedley Youngs store which was once the grandest and largest shops in Blyth. A prominent building with a large street frontage.
202	No 13 Bath Terrace	✓				✓								х	Grade II listed
203	No 24 Bridge Street, Blyth	~				х	✓	x	✓	x	х	√	~	√	Attractive and prominent building within the conservation area. Former gas board office. Included within the former BVBC local list.
204	No 4 Bridge Street, Blyth	~				х	✓	✓	✓	x	х	х	х	√	A rare Art Deco building surviving within the town – adding to the town's architectural heritage.
205	No 41 Waterloo Road, Blyth	✓				х	✓	х	✓	x	х	х	√	√	A prominent and well-constructed stone building highly visible in the street-scene. Included within the former BVBC local list.
206	No 43 Waterloo Road, Blyth	~				х	√	х	√	x	х	х	√	√	A highly ornate building, very visible in the street-scene. Included on the former BVBC local list.
207	No 62 Regent Street, Blyth	✓				х	✓	х	✓	х	х	х	✓	√	A distinctive and prominent building in the street-scene. Included on the former BVBC local list.

			/pe o	f ass	et	Danismatad			Sign	nifica	nce			Proposed	
Ref	Name	Building	Structure	Site/ area	Other	Designated heritage asset	Age	Rarity	Aesthetic	Group	Archaeology	Historic Ass	Landmark	as non- designated heritage asset	Comments
208	No 72 Middleton Street, Blyth	✓				x	✓	x	✓	х	х	х	x	√	An attractive Victorian building of strong character which makes a positive contribution to the conservation area. Included on the former BVBC local list.
209	No 76 Middleton Street, Blyth	√				х	√	х	✓	х	х	х	х	√	An attractive Victorian building of strong character which makes a positive contribution to the conservation area. Included on the former BVBC local list.
210	No 78 Middleton Street, Blyth	✓				х	√	х	✓	х	х	х	х	√	An attractive Victorian building of strong character which makes a positive contribution to the conservation area. Included on the former BVBC local list.
211	No 79 Waterloo Road, Blyth	√				x	✓	x	✓	х	х	√	x	√	originally constructed in the early 19th century as Waterloo Villa. This was one of the larger detached villa houses that were built in the area for the professional classes of Blyth. To this has been added a series of modern shop buildings and the building itself also modified. Included on the former BVBC local list.
212	Nos 1 to 4 Bath Terrace, Blyth	✓				x	✓	х	√	√	х	х	х	✓	A series of late 19th century houses. They are a later addition to the original Bath Terrace and are first shown by the Ordnance Survey second edition. Important part of the character of this part of the conservation area. Included on the former BVBC local list.

		Ту	pe o	f ass	et	Designated			Sign	nifica	nce			Proposed	
Ref	Name	Building	Structure	Site/ area	Other	heritage asset	Age	Rarity	Aesthetic	Group	Archaeology	Historic Ass	Landmark	as non- designated heritage asset	Comments
213	Nos 1 to 7 Bridge Street, Blyth	√				x	✓	х	x	х	x	✓	х	√	Included within the conservation area as it forms part of the linear extension of the historic commercial centre towards Cowpen Quay. It led to the Victorian railway station. The side of number 3 has been used as the base for a painted advertisement selling a brand of matches.
214	Nos 1 to 8 Quayside House, Sussex Street, Blyth	✓				х	√	✓	✓	х	х	√	✓	✓	A former warehouse and brewery, now apartments. A rare survivor from Blyth's shipping, warehousing and industrial history. It bears faded painted lettering for the Blyth and Tyne Brewery Co Ltd which occupied the building.
215	Nos 14 to 17 Bath Terrace, Blyth	√				x	✓	x	√	✓	х	x	х	√	Numbers 14 to 17 Bath Terrace in Blyth are a further addition to the original part of Bath Terrace in the 1920s. This is first shown by the third edition of the Ordnance Survey mapping of the area published in 1924. The buildings are in the garden cottage style. Included on the former BVBC local list.

		Ту	/pe c	of ass	et	Dasiswatad			Sigr	nifica	nce			Proposed	
Ref	Name	Building	Structure	Site/ area	Other	Designated heritage asset	Age	Rarity	Aesthetic	Group	Archaeology	Historic Ass	Landmark	as non- designated heritage asset	Comments
216	Nos 2 to 12 Union Street, Blyth	✓				x	✓	х	✓	x	х	√	x	√	Important part of the character and appearance of the Blyth Central Conservation Area, in both townscape quality and historic significance defining a key period of development of the town. Included on the former BVBC local list.
217	Nos 2 to 6 Sussex Street, Blyth	√				x	✓	x	x	x	x	√	x	✓	Combine ground floor shops with first floor accommodation for the shopkeepers. These retain original or early features of some of the earlier shops. Included on the former BVBC local list.
218	Nos 21 to 25 Waterloo Road, Blyth	√				x	√	x	√	x	x	х	x	✓	A pair of later 19th century buildings possibly built as two semi-detached houses. These are brick buildings with stone dressings at the edges of the building, around the windows and doors. They may be shown by the Ordnance Survey first edition mapping of the area. An attractive pair of late 19th century buildings, prominent in the streetscene.
219	Nos 23 to 27 Bridge Street, Blyth	✓				х								✓	Combined as 23-31 – as pair

				of ass	et	Designated			Sign	nifica	nce			Proposed	
Ref	Name	Building	Structure	Site/ area	Other	Designated heritage asset	Age	Rarity	Aesthetic	Group	Archaeology	Historic Ass	Landmark	as non- designated heritage asset	Comments
220	Nos 27 and 29 Waterloo Road, Blyth	✓				x	<	√	√	x	x	х	x	✓	The building is of later 19th century date of dull red brick and stone. The building is largely symmetrical around a clock face in the Wellington Street front. Probably built in the 1890s, it is a visually unusual building with central clock. Included on the former BVBC local list.
221	Nos 31 to 35 Waterloo Road, Blyth	✓				x	√	х	✓	х	х	х	х	✓	A single building, probably built in the 1890s. It is an ornate property, in a prominent location in the street-scene. Included on the former BVBC local list.
222	Nos 35 to 39 Bridge Street, Blyth	√				x	√	х	√	х	х	х	х	✓	A single elaborate building symmetrical around two central doorways. It is dated '1901' on stone plaque and is an attractive, well-constructed Edwardian building located in a prominent location. Included on the former BVBC local list.
223	Nos 37 and 39 Waterloo Street, Blyth	1				x	✓	x	√	х	х	x	x	✓	Built in the 1890s. They appear to have been built as two parts of the same scheme, so they are not quite symmetrical. Modern shopfronts obscure the ground floor portions of the building, though the original features can be seen in the upper levels. An ornate property, in a prominent location in the street-scene. Included on the former BVBC local list.

		Ty	/pe o	f ass	et	D			Sign	nifica	nce			Proposed	
Ref	Name	Building	Structure	Site/ area	Other	Designated heritage asset	Age	Rarity	Aesthetic	Group	Archaeology	Historic Ass	Landmark	as non- designated heritage asset	Comments
224	Nos 4 and 6 Wensleydale Terrace	х				✓								х	Grade II listed
225	Nos 5-10 Bath Terrace	х				✓								Х	Grade II listed
226	Nos 62 to 64 Bridge Street, Blyth	✓					✓	х	✓	х	x	x	x	√	
227	Oddfellows Arms, Bridge Street, Blyth	~					✓	х	✓	x	х	✓	x	✓	An unusual building with typically odd mixture of High Victorian fashions in architecture. Included on the former BVBC local list.
228	Old Coal Shaft				✓	х	х	х	х	х	х	х	х	Х	Nothing visible on site, no additional information regarding significance.
229	Old Quay in the River Blyth				✓	х	х	х	х	х	х	х	х	Х	Nothing visible on site, no additional information regarding significance.
230	Old Waggonway				✓	х	х	х	х	х	х	х	х	х	Nothing visible on site, no additional information regarding significance.
231	Old Wagonway				✓	х	х	х	х	х	х	х	х	х	Nothing visible on site, no additional information regarding significance.
232	Opencast mine near Bebside North Farm				✓	х	х	х	х	х	х	х	х	х	Nothing visible on site, no additional information regarding significance.
234	Opencast mining at Bebside Colliery				✓	х	x	x	x	x	х	х	x	X	Duplicate entry

		Ту	/pe c	of ass	et	Danimatad			Sigr	nifica	nce			Proposed	
Ref	Name	Building	Structure	Site/ area	Other	Designated heritage asset	Age	Rarity	Aesthetic	Group	Archaeology	Historic Ass	Landmark	as non- designated heritage asset	Comments
235	Oval pit excavated at Cowpen				✓	х	x	х	х	х	х	х	х	х	Nothing visible on site, no additional information regarding significance.
236	Park Farm Cottages, Newsham	✓				х	x	x	x	x	x	x	x	х	Although the cottages are included on the HER there is no additional information regarding their significance. The HER explains that they were built between 1858 and 1863, probably for agricultural workers.
237	Park Farm, Newsham	√				х	х	x	х	х	х	х	x	х	Although the farm is included on the HER there is no additional information regarding its significance. It was built between 1840 and 1858. The former farm buildings were converted to residential use early in the 2000s.
238	Pavilion at Miners Welfare Park, New Delaval	✓				х	х	х	х	х	х	х	х	х	Duplicate entry
239	Pillbox				√	х	x	х	х	х	х	х	х	х	Nothing visible on site, no additional information regarding significance.
240	Pillbox				✓	х	х	х	х	х	х	х	х	х	Nothing visible on site, no additional information regarding significance.
241	<u>Pillbox</u>				√	х	х	х	х	х	х	х	х	Х	Nothing visible on site, no additional information regarding significance.
242	Pillbox				✓	х	х	х	х	х	х	х	х	Х	Nothing visible on site, no additional information regarding significance.

		Ty	ype o	f ass	et	Danismatad			Sign	nifica	nce			Proposed	
Ref	Name	Building	Structure	Site/ area	Other	Designated heritage asset	Age	Rarity	Aesthetic	Group	Archaeology	Historic Ass	Landmark	as non- designated heritage asset	Comments
243	<u>Pillbox</u>				√	х	х	х	х	х	х	х	х	х	Nothing visible on site, no additional information regarding significance.
244	<u>Pillbox</u>				√	х	х	х	х	х	х	х	х	Х	Nothing visible on site, no additional information regarding significance.
245	<u>Pillbox</u>				√	х	х	х	х	х	х	х	х	Х	Nothing visible on site, no additional information regarding significance.
246	<u>Pillbox</u>				✓	х	х	х	х	х	х	х	х	Х	Nothing visible on site, no additional information regarding significance.
247	<u>Pillbox</u>				√	х	х	х	х	х	х	х	х	Х	Nothing visible on site, no additional information regarding significance.
248	<u>Pillbox</u>				√	х	х	х	х	х	х	х	х	Х	Nothing visible on site, no additional information regarding significance.
249	Pilot's Watch House				√	х	х	х	х	х	х	х	х	Х	Nothing visible on site, no additional information regarding significance.
250	Pits of uncertain date, Blyth				√	х	х	х	х	х	х	х	х	х	Nothing visible on site, no additional information regarding significance.
251	Police Station	✓				✓								Х	Grade II listed
252	Possible air raid shelter near Kitty Brewster Farm				✓	х	х	х	х	х	х	х	х	х	Nothing visible on site, no additional information regarding significance.
253	Possible anti-tank gun emplacement				✓	х	х	х	х	х	х	х	х	Х	Nothing visible on site, no additional information regarding significance.

		Ту	/pe o	f ass	et	Dasisuatad			Sigr	nifica	nce			Proposed	
Ref	Name	Building	Structure	Site/ area	Other	Designated heritage asset	Age	Rarity	Aesthetic	Group	Archaeology	Historic Ass	Landmark	as non- designated heritage asset	Comments
254	Possible military camp remains between South Bebside and Horton Burn				✓	х	x	х	х	х	х	х	x	х	Nothing visible on site, no additional information regarding significance.
255	Possible pillbox site				✓	х	х	х	х	х	х	х	х	х	Nothing visible on site, no additional information regarding significance.
256	Possible pits west of Chase Farm Drive				✓	х	х	х	х	х	х	х	х	х	Nothing visible on site, no additional information regarding significance.
257	Possible prehistoric pits, Cowpen				√	х	x	х	x	х	х	x	х	х	Nothing visible on site, no additional information regarding significance.
258	Post Medieval occupation spread at Park Farm, Newsham				✓	х	х	х	х	х	х	Х	х	х	Nothing visible on site, no additional information regarding significance.
259	Post Office, no 21 Bridge Street, Blyth	✓				х	✓	х	✓	х	х	✓	✓	✓	A large early 20th century building, purpose build as a post office. It is located in a prominent corner position, rather typical of the Government buildings of the time 'using good quality materials, detailing and construction. Included on the former BVBC local list.
260	<u>Prehistoric</u> <u>Hammer</u>				✓	х	х	х	Х	х	х	х	х	Х	Find spot

		Ty	/pe c	f ass	et	Designated			Sigr	nifica	nce			Proposed	
Ref	Name	Building	Structure	Site/ area	Other	Designated heritage asset	√ge	Rarity	Aesthetic	Group	Archaeology	Historic Ass	Landmark	as non- designated heritage asset	Comments
261	Presbyterian Meeting Place				√	х	х	х	х	х	х	х	х	х	Nothing visible on site, no additional information regarding significance.
262	Presbytery to the Church of Our Lady and Saint Wilfrid, Waterloo Road, Blyth	~				х	√	x	✓	х	х	√	x	√	A mid-19th century house for the priests associated with the Church of Our Lady and St Wilfrid. It is an attractive Victorian gothic building of some visual interest. Included of the former BVBC local list.
263	Prince of Wales, Waterloo Road, Blyth	√				х	✓	х	~	x	х	х	~	√	Dated '1899' on corner gable. A landmark building located in a prominent corner plot. Included on the former BVBC local list.
264	Railway Viaduct		✓			✓								Х	Grade II listed
265	Rangefinder tower, Link House Battery/Blyth Coastal Defence Battery		✓			√								х	Grade II listed and scheduled
266	Rectangular pillbox covering road exit from beach				✓	х	х	х	х	х	х	х	х	х	Nothing visible on site, no additional information regarding significance.
267	Rectangular pillbox within the port				✓	х	х	х	х	х	х	х	х	х	Nothing visible on site, no additional information regarding significance.
268	Rectilinear enclosure				✓	х	х	х	х	х	х	х	х	Х	Nothing visible on site, no additional information regarding significance.

		Ту	/pe o	f ass	et	Designated			Sign	nifica	nce			Proposed	
Ref	Name	Building	Structure	Site/ area	Other	Designated heritage asset	Age	Rarity	Aesthetic	Group	Archaeology	Historic Ass	Landmark	as non- designated heritage asset	Comments
269	Rectilinear enclosure near Hathery Lane				✓	х	х	х	х	х	X	X	х	х	Nothing visible on site, no additional information regarding significance.
270	Reputed Roman mosaic, Bath Terrace				✓	х	х	х	х	х	х	x	х	х	Nothing visible on site, no additional information regarding significance.
271	Reservoir by Newsham Colliery				✓	x	х	х	х	х	х	х	х	x	Within a wider area proposed for designation as LGS (Newsham Pond) – one of the reasons for the proposed designation is that the wider area includes HER entries.
272	Reservoir for the railway				√	х	х	х	х	х	х	х	х	х	Nothing visible on site, no additional information regarding significance.
273	Reservoir near Cowpen Colliery A				√	х	х	х	х	х	х	х	х	Х	Nothing visible on site, no additional information regarding significance.
274	Ridge and furrow and narrow ridge and furrow at Horton				✓	х	х	х	х	х	х	х	х	х	No additional information regarding significance.
275	Ridge and furrow around Bebside Hall.				✓	х	х	х	х	х	х	х	х	х	No additional information regarding significance.
276	Ridge and furrow around Cowpen Hall				√	×	х	х	х	x	x	x	х	x	Nothing visible on site, no additional information regarding significance.

		Ту	pe o	f ass	et	Designated			Sigr	nifica	nce			Proposed	
Ref	Name	Building	Structure	Site/ area	Other	Designated heritage asset	Age	Rarity	Aesthetic	Group	Archaeology	Historic Ass	Landmark	as non- designated heritage asset	Comments
277	Ridge and furrow at Bebside				✓	х	х	х	х	х	х	х	х	х	No additional information regarding significance.
278	Ridge and furrow at Newsham				✓	х	х	х	х	х	х	х	х	х	No additional information regarding significance.
279	Ridge and furrow at Park Farm, Newsham				✓	х	х	х	х	х	х	х	х	х	No additional information regarding significance.
280	Ridge and furrow at Pecket Close				√	х	х	х	х	х	х	х	х	х	No additional information regarding significance.
281	Ridge and furrow in fields between Horton Beck and St Mary's Chapel				✓	х	х	х	х	х	х	х	х	х	No additional information regarding significance.
282	Ridge and furrow near Kitty Brewster's Farm				√	х	х	х	х	х	х	х	х	х	No additional information regarding significance.
283	Ridge and furrow near Twelfth Avenue				✓	х	х	х	х	х	х	х	х	х	No additional information regarding significance.
284	Ridge and furrow near the Old Stables, Bebside Furnace Road.				✓	x	x	x	x	x	x	x	x	х	No additional information regarding significance.

		Ту	/pe o	f ass	et	D			Sign	nifica	nce			Proposed	
Ref	Name	Building	Structure	Site/ area	Other	Designated heritage asset	Age	Rarity	Aesthetic	Group	Archaeology	Historic Ass	Landmark	as non- designated heritage asset	Comments
285	Ridge and furrow west of Bebside North Farm				✓	х	х	х	х	х	х	х	х	х	No additional information regarding significance.
286	Ridge and furrow, narrow ridge and furrow and a hollow way at Newsham.				✓	х	х	x	x	x	х	х	х	х	No additional information regarding significance.
287	Ridley Place				✓	х	х	х	х	х	х	х	х	Х	Nothing visible on site, no additional information regarding significance.
288	Roadblock with concrete blocks				✓	х	х	х	х	х	х	х	х	Х	Nothing visible on site, no additional information regarding significance.
289	Roadblock with concrete blocks				✓	х	х	х	х	х	х	х	х	Х	Nothing visible on site, no additional information regarding significance.
290	Roman Coin				✓	х	х	х	х	х	х	х	х	Х	Findspot
291	Roman Catholic Church of St Cuthbert, Cowpen	✓				√								х	Grade II listed
292	Roman coins from Blyth				✓	x	х	х	х	х	х	х	х	×	Findspot
293	Rope and Chain Manufactory				✓	х	х	х	х	х	х	х	х	х	Nothing visible on site, no additional information regarding significance.
294	Ropery				✓	х	х	х	х	х	х	х	х	х	Nothing visible on site, no additional information regarding significance.

		Ty	/pe c	of ass	et	Dasismatad			Sigr	nifica	nce			Proposed	
Ref	Name	Building	Structure	Site/ area	Other	Designated heritage asset	Age	Rarity	Aesthetic	Group	Archaeology	Historic Ass	Landmark	as non- designated heritage asset	Comments
295	Ropery				✓	х								Х	Nothing visible on site, no additional information regarding significance.
296	Saint Wilfrid's Infant School, Arthur Street, Blyth	√				х	√	х	✓	х	х	√	х	√	Saint Wilfrid's Infant School building is a mid- 19th century. It was built as part of the development of Church of Our Lady and St Wilfrid for the rapidly increasing population of Blyth during the 19th century. An attractive Victorian gothic building of some visual interest. Included on the former BVBC local list.
297	Salt Pan				√	х	х	х	х	х	х	х	х	х	Nothing visible on site, no additional information regarding significance.
298	Salt Pans				✓	х	х	х	х	х	х	х	х	х	Nothing visible on site, no additional information regarding significance.
299	Salt Pans				✓	х	х	х	х	х	х	х	х	х	Nothing visible on site, no additional information regarding significance.
300	Salt Pans				✓	х	х	х	х	х	х	х	х	х	Nothing visible on site, no additional information regarding significance.
301	Saw Mill				√	х	х	х	х	х	х	х	х	х	Nothing visible on site, no additional information regarding significance.
302	Scatter of hollow near Bebside Lane				✓	х	х	х	х	х	х	х	х	х	Nothing visible on site, no additional information regarding significance.

		Ty	/pe o	f ass	et	Danismatad			Sign	nifica	nce			Proposed	
Ref	Name	Building	Structure	Site/ area	Other	Designated heritage asset	Age	Rarity	Aesthetic	Group	Archaeology	Historic Ass	Landmark	as non- designated heritage asset	Comments
303	Seaton Delaval Colliery Railway				✓	x	х	х	х	x	х	х	x	×	Within a wider area proposed for designation as LGS (Golf Course) – one of the reasons for the proposed designation is that the wider area includes HER entries.
304	Sheepfold				√	х	х	х	х	х	х	х	х	х	Nothing visible on site, no additional information regarding significance.
305	Ship Building Yard				√	х	х	х	х	х	х	х	х	Х	Nothing visible on site, no additional information regarding significance.
306	Ship Building Yard				√	х	х	х	х	х	х	х	х	Х	Nothing visible on site, no additional information regarding significance.
307	Ship Building Yard				✓	х	х	х	х	х	х	х	х	Х	Nothing visible on site, no additional information regarding significance.
308	Ship Building Yard				√	х	х	х	х	х	х	х	х	Х	Nothing visible on site, no additional information regarding significance.
309	Ship Building Yard				√	х	х	х	х	х	х	х	х	х	Nothing visible on site, no additional information regarding significance.
310	Ship Building Yard				√	х	х	х	х	х	х	х	х	Х	Nothing visible on site, no additional information regarding significance.
311	<u>Shipwreck</u>				√	х	х	х	х	х	х	х	х	х	Nothing visible on site, no additional information regarding significance.
312	Shipwreck				✓	х	х	х	х	х	х	х	х	х	Nothing visible on site, no additional information regarding significance.

		Ty	ype o	f ass	et	D			Sign	nifica	nce			Proposed	
Ref	Name	Building	Structure	Site/ area	Other	Designated heritage asset	Age	Rarity	Aesthetic	Group	Archaeology	Historic Ass	Landmark	as non- designated heritage asset	Comments
313	Signal post on railway				✓	x	х	х	х	х	х	х	х	×	Within a wider area proposed for designation as LGS (Golf Course) – one of the reasons for the proposed designation is that the wider area includes HER entries.
314	Signal post on railway				✓	x	х	х	х	x	х	х	х	х	Within a wider area proposed for designation as LGS (Rear of Newshan Road) – one of the reasons for the proposed designation is that the wider area includes HER entries.
315	Signal post on railway				√	x	x	x	x	x	x	x	x	х	Within a wider area proposed for designation as LGS (South of the River Blyth, east of Halfpenny Woods) – one of the reasons for the proposed designation is that the wider area includes HER entries.
316	Signal post on railway				√	x	х	х	х	х	х	x	х	х	Within a wider area proposed for designation as LGS (Golf Course)—one of the reasons for the proposed designation is that the wider area includes HER entries.
317	Signal post on railway				✓	х	x	х	х	х	х	х	х	х	Nothing visible on site, no additional information regarding significance.
318	Site of Bebside Colliery				√	х	x	х	х	х	х	х	х	Х	Nothing visible on site, no additional information regarding significance.
319	Site of Bebside Station				✓	х	х	х	х	х	х	х	х	х	Nothing visible on site, no additional information regarding significance.

		Ту	/pe o	f ass	et	Designated			Sign	nifica	nce			Proposed	
Ref	Name	Building	Structure	Site/ area	Other	Designated heritage asset	Age	Rarity	Aesthetic	Group	Archaeology	Historic Ass	Landmark	as non- designated heritage asset	Comments
320	Site of Meggie's Burn Cottage				✓	x	х	х	х	х	х	х	х	х	Within a wider area proposed for designation as LGS (Meggie's Burn) – one of the reasons for the proposed designation is that the wider area includes HER entries.
321	Site of Meggie's Burn Ford				✓	х	х	х	х	х	х	х	х	х	Within a wider area proposed for designation as LGS (Meggie's Burn) – one of the reasons for the proposed designation is that the wider area includes HER entries.
322	Site of Newsham Colliery housing				✓	х	х	х	х	х	х	х	х	х	Nothing visible on site, no additional information regarding significance.
323	Site of Old Vi carage, Bridge Street				✓	х	х	х	х	х	х	х	х	х	Nothing visible on site (rebuilt), no additional information regarding significance.
324	Site of The Willow Tree Inn				✓	х	х	х	х	х	х	х	х	х	Nothing visible on site, no additional information regarding significance.
325	Site of a level crossing south of Blyth				✓	х	х	х	х	х	х	х	х	х	Nothing visible on site, no additional information regarding significance.
326	Site of footbridge across Meggie's Burn				✓	х	x	х	х	x	х	x	х	Х	Nothing visible on site, no additional information regarding significance.
327	Site of former Thomas Knight Memorial Hospital, Blyth				✓	x	х	х	х	x	х	X	х	X	Nothing visible on site, no additional information regarding significance. Included on former BVBC local list, now demolished

		Ty	/pe o	f ass	et	Danismatad			Sign	nifica	nce			Proposed	
Ref	Name	Building	Structure	Site/ area	Other	Designated heritage asset	Age	Rarity	Aesthetic	Group	Archaeology	Historic Ass	Landmark	as non- designated heritage asset	Comments
328	Site of milepost on railway, Newsham				✓	х	х	х	х	х	х	x	х	х	Nothing visible on site, no additional information regarding significance.
329	Site of milepost on railway, Newsham				✓	х	х	х	х	х	х	x	х	х	Nothing visible on site, no additional information regarding significance.
330	Site of milestone on road				√	х	х	х	х	х	х	х	х	Х	Nothing visible on site, no additional information regarding significance.
331	Site of mound south of Horton Farm				✓	х	x	х	х	х	х	x	х	х	Nothing visible on site, no additional information regarding significance.
332	Site of signal post near Newsham Station				✓	х	х	х	х	х	х	x	х	х	Nothing visible on site, no additional information regarding significance.
333	Site of signal post on railway				√	х	х	х	х	х	х	х	х	х	Nothing visible on site, no additional information regarding significance.
334	Site of terraces at Newsham				√	х	х	х	х	х	х	х	х	х	Nothing visible on site, no additional information regarding significance.
335	Site of the Model Brickworks, Cowpen				✓	х	х	х	х	х	х	х	х	х	Nothing visible on site, no additional information regarding significance.
336	Site of water tower				√	х	х	х	х	х	х	х	х	х	Nothing visible on site, no additional information regarding significance.
337	Slipway				✓	х	х	х	х	х	х	х	х	х	Nothing visible on site, no additional information regarding significance.

		Ty	/pe o	f ass	et	Danismatad			Sign	nifica	nce			Proposed	
Ref	Name	Building	Structure	Site/ area	Other	Designated heritage asset	Age	Rarity	Aesthetic	Group	Archaeology	Historic Ass	Landmark	as non- designated heritage asset	Comments
338	Smithy				√	х	х	х	х	х	х	х	х	х	Nothing visible on site, no additional information regarding significance.
339	Smithy				√	х	х	х	х	х	х	х	х	х	Nothing visible on site, no additional information regarding significance.
340	Smithy				√	х	х	х	х	х	х	х	х	Х	Nothing visible on site, no additional information regarding significance.
341	South Bebside				√	х	х	х	х	х	х	х	х	Х	Nothing visible on site, no additional information regarding significance.
342	Spring near Kitty Brewster's Farm				√	х	х	х	х	х	х	х	х	х	Spring, no additional information regarding significance.
343	St Cuthbert's Church Hall, Bridge Street, Blyth	√				x	√	х	✓	х	х	√	✓	√	Dated c.1925. This is a large brick built building with some decorative elements including some sandstone battlements and an oriel window to imitate earlier medieval buildings. An ornamental building, very prominent in a corner position. Included on the former BVBC local list.
344	St Mary's Chapel	✓				✓								Х	Grade II listed
345	Stable block				✓	х	х	x	х	х	х	х	х	х	Within a wider area proposed for designation as LGS (South of the River Blyth, east of Halfpenny Woods) – one of the reasons for the proposed designation is that the wider area includes HER entries.

		Ту	/pe o	f ass	et	Designated			Sigr	nifica	nce			Proposed	
Ref	Name	Building	Structure	Site/ area	Other	Designated heritage asset	Age	Rarity	Aesthetic	Group	Archaeology	Historic Ass	Landmark	as non- designated heritage asset	Comments
346	Station Master's House, Delaval Terrace, Blyth	✓				х	✓	✓	х	х	x	✓	х	✓	Built in 1884 on the site of the old Cowpen Lodge. It is the last surviving example of Blyth's Railway architectural heritage and bears a commemorative Blue Plaque. Included on the former BVBC local list.
347	Station Master's House, Newsham														Duplicate entry (197)
348	Steamboat Inn, Bridge Street, Blyth	√				x	√	х	√	х	х	√	✓	✓	An attractive, well constructed building located in what had been the commercial centre of Blyth and with a prominent street frontage. Some excellent quality moulded plaster ceilings in the 1st floor ballrooms. Included on the former BVBC local list.
349	Stepping stones across the River Blyth				√	х	х	х	х	х	х	х	х	х	Within a wider area proposed for designation as LGS (Half Penny Woods) – one of the reasons for the proposed designation is that the wider area includes HER entries.
350	Stob Mill				√	х	х	х	х	х	х	х	х	Х	Nothing visible on site, no additional information regarding significance.
351	Stone Ball				✓	х	х	х	х	х	Х	Х	х	Х	Findspot
352	Straugham Tomb		✓			✓								Х	Within a grade II listed building
353	Summer House				✓	х	х	х	х	х	х	х	х	Х	Nothing visible on site, no additional information regarding significance.

		Ty	ype o	f ass	et	Dasismatad			Sign	nifica	nce			Proposed	
Ref	Name	Building	Structure	Site/ area	Other	Designated heritage asset	Age	Rarity	Aesthetic	Group	Archaeology	Historic Ass	Landmark	as non- designated heritage asset	Comments
354	TA Drill Hall, Cowpen Road, Blyth	✓				x	х	х	x	х	х	х	х	×	A study by Historic England highlights that the original location of the hall element remains unclear as the main building does not house a hall.
355	The Bebside Inn	✓				x	√	х	х	х	х	х	х	✓	This inn is noted in early mapping of the area; it is situated on one of the main roads west from Blyth. Inns were frequently built as part of turnpike schemes. Many of these inns have now been bypassed by the now main roads - but others, such as here, remain in their original function.
356	The Horse and Wagon				√	х	х	х	х	х	х	х	х	х	Nothing visible on site, no additional information regarding significance.
357	The Hum Ford				√	x	х	x	x	х	х	х	x	x	Within a wider area proposed for designation as LGS (Halfpenny Woods) – one of the reasons for the proposed designation is that the wider area includes HER entries.
358	The Kings Arms				✓	х	х	х	х	х	х	х	х	х	Nothing visible on site, no additional information regarding significance.
359	The Mason's Arms				√	х	х	х	х	х	х	х	х	Х	Nothing visible on site, no additional information regarding significance.
360	The Pullman, Regent Street, Blyth	✓				х	✓	x	✓	x	x	x	x	✓	Included on the former BVBC local list for aesthetic value.

		Ту	/pe c	of ass	et	Designated			Sigi	nifica	nce			Proposed	
Ref	Name	Building	Structure	Site/ area	Other	Designated heritage asset	Age	Rarity	Aesthetic	Group	Archaeology	Historic Ass	Landmark	as non- designated heritage asset	Comments
361	The Ship Inn				✓	х	х	х	х	х	х	x	х	х	Nothing visible on site, no additional information regarding significance.
362	The Top House PH, Marlow Street, Blyth	~					√	х	√	x	х	√	х	√	Late 19th century public house. An ornamental building fronting the intersection of two streets. Included on the former BVBC local list.
363	The Wallaw Cinema	✓				✓								X	Grade II listed
364	The Waterloo Public House, 17 Bondicar Terrace, Blyth	✓				х	√	х	✓	х	х	x	х	√	A public house with Arts and Crafts styling, makes a positive contribution to the street-scene. Included on the former BVBC local list.
365	The Windmill PH, Cowpen Road, Blyth	~				x	√	х	√	×	х	✓	х	√	Late 19th/early 20th century public house in Arts and Crafts style. It is a very ornamental mock-Tudor building, retaining most of its original external appearance, and is very prominent in the street-scene. Included on the former BVBC local list.
366	Thoroton Cottage				✓	х	х	х	х	х	х	х	х	х	Nothing visible on site, no additional information regarding significance.
367	<u>Timber Yard</u>				✓	х	х	х	х	х	х	х	х	х	Nothing visible on site, no additional information regarding significance.
368	<u>Timber Yard</u>				✓	х	х	х	х	х	х	х	х	х	Nothing visible on site, no additional information regarding significance.

		Ty	/pe o	f ass	et	Dasisuatad			Sigr	nifica	nce			Proposed	
Ref	Name	Building	Structure	Site/ area	Other	Designated heritage asset	Age	Rarity	Aesthetic	Group	Archaeology	Historic Ass	Landmark	as non- designated heritage asset	Comments
369	Twenty anti-tank blocks, South Beach				✓	x	х	х	х	х	х	х	х	х	Within a wider area proposed for designation as LGS (Blyth Links & Beach Gardens) – one of the reasons for the proposed designation is that the wider area includes HER entries.
370	Uncertain mound near Gosport Way, Newsham				✓	х	х	х	х	х	х	х	х	х	Nothing visible on site, no additional information regarding significance.
371	United Presbyterian Chapel, Blyth				✓	х	х	х	х	х	х	x	х	х	Nothing visible on site, no additional information regarding significance.
372	Unknown building, Link House Battery/Blyth Coastal Defence Battery	✓				✓								х	Grade II listed and scheduled monument
373	Waggonway				√	х	х	х	х	х	х	х	х	Х	Nothing visible on site, no additional information regarding significance.
374	Wagonway				√	х	х	х	х	х	х	х	х	Х	Nothing visible on site, no additional information regarding significance.
375	Wagonway				✓	х	х	х	х	х	х	х	х	Х	Nothing visible on site, no additional information regarding significance.
376	Wagonway				✓	х	х	х	Х	х	х	х	х	х	Nothing visible on site, no additional information regarding significance.

		Ту	/pe o	f ass	et	Designated			Sign	nifica	nce			Proposed	
Ref	Name	Building	Structure	Site/ area	Other	Designated heritage asset	Age	Rarity	Aesthetic	Group	Archaeology	Historic Ass	Landmark	as non- designated heritage asset	Comments
377	Wagonway				✓	х	х	х	х	х	х	х	х	x	Within a wider area proposed for designation as LGS (Isabella Heap) – one of the reasons for the proposed designation is that the wider area includes HER entries.
378	Wagonway				√	х	х	х	х	х	х	х	х	х	Nothing visible on site, no additional information regarding significance.
379	War Memorial		✓			✓								Х	Grade II listed
380	War Memorial in Miners' Welfare Park		✓			√								х	Grade II listed
381	Warehouse on Ridley Street/Tate Street, Blyth	√				x	√	✓	✓	х	х	✓	√	√	Elaborate building of the late 19 th / early 20th century. This building used to be warehouse, likely in connection with the adjoining Customs House. It is a prominent building, retaining much character and making a positive contribution to the street-scene. Included on the former BVBC local list.
382	Warrant Officer's Quarters (Fort House), Link House Battery/Blyth Coastal Defence Battery	✓				x	х	х	х	х	х	✓	х	✓	Built specifically as quarters for Warrant Officers stationed on the defence battery.

		Ту	pe o	f ass	et	Designated			Sigr	nifica	nce			Proposed	
Ref	Name	Building	Structure	Site/ area	Other	Designated heritage asset	Age	Rarity	Aesthetic	Group	Archaeology	Historic Ass	Landmark	as non- designated heritage asset	Comments
383	Wash house (?), Link House Battery/Blyth Coastal Defence Battery	✓				√								x	Grade II listed and scheduled monument
384	Watermill				√	х	х	х	х	х	х	х	х	х	Nothing visible on site, no additional information regarding significance.
385	Watts and English Headstones		✓			✓								Х	Grade II listed
386	Well				✓	х	х	х	х	х	х	х	х	Х	Nothing visible on site, no additional information regarding significance.
387	Well at Horton Castle, Blyth				√	х	х	х	х	х	х	х	х	Х	Nothing visible on site, no additional information regarding significance.
388	Well near Horton Castle, Blyth				√	х	х	х	х	х	х	х	х	Х	Nothing visible on site, no additional information regarding significance.
389	Wellesley School				✓	х	х	х	х	х	х	х	х	Х	Nothing visible on site, no additional information regarding significance.
390	Wesleyan Methodist Chapel, Blyth				√	х	х	х	х	х	х	х	х	х	Nothing visible on site, no additional information regarding significance.
391	Western Breakwater				✓	х	х	х	х	х	х	х	х	Х	Breakwater

		Ту	/pe o	f ass	et	Designated			Sign	nifica	nce			Proposed	
Ref	Name	Building	Structure	Site/ area	Other	Designated heritage asset	Age	Rarity	Aesthetic	Group	Archaeology	Historic Ass	Landmark	as non- designated heritage asset	Comments
392	Willie Carr's Blacksmith Forge	✓				x	x	x	x	x	x	x	x	x	Boathouse Garage (Quay Road) – has previously had permission for residential development – is included on the HER which dates the building to 1733. Officer report for residential development states that the building has been significantly altered (internally and externally) to a point that its historical significance has reduced. Included on the former BVBC local list.
393	Windmill				✓	х	х	х	х	х	х	х	х	Х	Nothing visible on site, no additional information regarding significance.
394	World War I memorial, Ridley Park, Blyth		✓			✓								Х	Grade II listed
395	World War II memorial, Ridley Park, Blyth		✓			√								х	Grade II listed
396	World War pillbox, Blyth South Beach				√	х	х	х	х	х	х	х	х	х	Nothing visible on site, no additional information regarding significance.
397	Wreck on Blyth South Beach				√	х	х	х	х	х	х	х	х	х	Nothing visible on site, no additional information regarding significance.

	Type of asset		Designated			Sigr	nifica	nce			Proposed				
Ref	Name	Building	Structure	Site/ area	Other	Designated heritage asset	Age	Rarity	Aesthetic	Group	Archaeology	Historic Ass	Landmark	as non- designated heritage asset	Comments
398	YMCA, Bondicarr Terrace/Wolsley Terrace, Blyth	✓				x	✓	х	✓	\	х	✓	х	✓	A prominent Early 19thC former large dwelling making a significant contribution to the street-scene; probably one of the earliest dwellings in the street, and retaining at least some of its original garden plot. Included on the former BVBC local list.
	1			•		Asse	ts pr	opos	ed th	roug	h ea	rly e	ngag	ement	
399	The Harbour Commissioners Office	✓				√						-		х	Grade II listed
400	The Old Police Station	✓				✓								х	Grade II listed
401	Catapult					х	х	х	х	х	х	х	х	х	Modern buildings which whilst important to the town it is not considered a heritage asset
402	Turbines on Alcan Wharf		✓			х								х	Lies within East Bedlington Parish
403	Railway				✓	х	х	х	х	x	х	х	x	х	Important elements of the railway heritage have been proposed as either LGS or non-designated heritage assets
404	Port of Blyth			✓		х	х	х	х	x	х	х	x	х	Difficult to include the whole of the port – the specific heritage assets have been identified individually
405	The Phoenix Theatre	√					х	х	х	х	х	х	х	Х	Modern building which whilst important to the town it is not considered a heritage asset

			pe o	f ass	et	Designated			Sign	nifica	nce			Proposed	
Ref	Name	Building	Structure	Site/ area	Other	heritage asset	Age	Rarity	Aesthetic	Group	Archaeology	Historic Ass	Landmark	as non- designated heritage asset	Comments
	Sites with blue commemorative plaques														
406	Blyth Library Building	✓				х								✓	Proposed as NDHA20
407	Blyth Spartans Clubhouse	✓				х								х	Proposed as LGS which includes historical association
408	Blyth Battery	✓				✓								Х	Scheduled monument and listed building
409	Offshore House, Albert Street, Blyth			✓		х								√	Site of the original shipyard
410	28 Delaval Terrace	✓				Х								✓	Proposed as NDHA53
411	St Cuthbert's Church, 27 Wellington Street	✓				х								√	Proposed as NDHA52
412	Keel Row Shopping Centre				✓	х								х	Nothing visible on site
413	Blue plaque on Bob Elliott House, Wright Street													?	
414	Blyth Tall Ship, Apprentice Workshop, Quayside, South Harbour	√				x								√	Proposed as NDHA37

	Type of asset		et	Danismatad			Sigr	nifica	nce			Proposed			
Ref	Name	Building	Structure	Site/ area	Other	Designated heritage asset	Age	Rarity	Aesthetic	Group	Archaeology	Historic Ass	Landmark	as non- designated heritage asset	Comments
415	Blue plaque on Bebside Care Home, Patterdale Road				✓	x								x	Nothing visible on site
416	Frameworks, 24 Bridge St	✓				x								✓	Proposed as NDHA24
417	Port of Blyth, South Harbour				✓	х								×	Nothing visible on site
418	13 Bath Terrace	✓				х								✓	Proposed as NDHA38
419	The Commissioners Quay Inn, Quay Road				√	х								х	Nothing visible on site
420	Royal Northumberland Yacht Club, South Harbour				✓	х								х	Nothing visible on site
421	Links View, Blyth	✓				х								✓	Proposed as NDHA23
422	Keel Row Shopping Centre, Blyth				✓	х								х	Nothing visible on site
423	Richard Stannard House, 40 Bridge St	✓				х								√	Proposed as NDHA44

	Ref Name Structure		f ass	et	D			Sigr	nifica	nce			Proposed		
Ref			Structure	Site/ area	Other	Designated heritage asset	Age	Rarity	Aesthetic	Group	Archaeology	Historic Ass	Landmark	as non- designated heritage asset	Comments
424	Dave Stephens Centre, Links Road				✓	х								х	Nothing visible on site
425	Bradleys Master Locksmiths, King Street				✓	х								х	Nothing visible on site
426	Arms Evertyne House, Quay Road				✓	х								х	Nothing visible on site
427	Thomas Knight Home, 1 Beaconsfield Street				✓	х								х	Nothing visible on site
428	St Cuthbert's Church, 27 Wellington Street	✓				х								√	Proposed as NDHA52

Appendix 2 Individual asset assessment forms

Asset reference	NDHA01	NDHA01									
Asset name	22 Bridge	22 Bridge Street (former Barclays Bank)									
Asset type	Building ✓ Structure Site/ area Other										
Ownership	Chrome Classic Investments										





	Assessment of significance								
Designated HA	Х	Lies within the Blyth Central Conservation Area							
Age	✓	ate 19 th century							
Rarity	Х								
Aesthetic value	✓	Prominent red brick building with Dutch-style gables. An ornamental and distinctive building. The conservation area character appraisal highlights that the building contributes to the historic street scene. Its two principal features being the north and east facing ornamental gables projecting out of the roof pitch and the extensive use of terracotta details to the eaves and over the front door.							
Group value	Х								
Archaeological	Х								
Historical ass.	Х								
Landmark	✓	Prominent location within the conservation area.							
Conclusion									

Considered appropriate for identification as a non-designated heritage asset as a result of its age and aesthetic value

Asset reference	NDHA02	NDHA02								
Asset name	Beach Bar	Beach Bandstand								
Asset type	Building Structure ✓ Site/ area Other									
Ownership	Northumberland County Council									



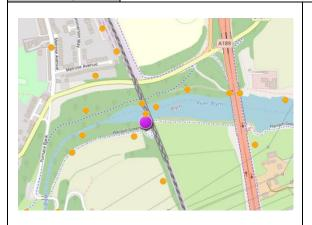


	Assessment of significance								
Designated HA	Х								
Age	✓	Dates from 1929							
Rarity	✓	Was originally surrounded by water.							
Aesthetic value	✓	Forms and important part of Beach Gardens							
Group value	Х								
Archaeological	Х								
Historical ass.	✓	It is understood that the bandstand was built by soldiers who had returned							
		from WWI							
Landmark	✓	Described as an iconic coastal landmark in the HER							

Conclusion

Considered appropriate for identification as a non-designated heritage asset as a result of its age, rarity, aesthetic value, historical association and as a landmark.

Asset reference	NDHA03	NDHA03									
Asset name	Bedlington	Bedlington Viaduct (HER entry is Bebside Viaduct)									
Asset type	Building	Building Structure ✓ Site/ area Other									
Ownership	Network Rail Infrastructure Limited										

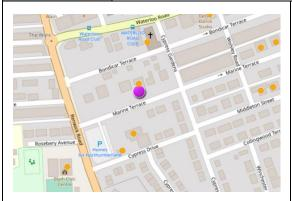




	Assessment of significance									
Designated HA	Х									
Age	✓	The current structure was built in 1930.								
Rarity	Х									
Aesthetic value	Х									
Group value	Х									
Archaeological	х									
Historical ass.	V	The Bedlington Coal Company built the first Bedlington Viaduct in June 1850 at a cost of £26,000 as part of its line from Newsham to Bedlington. It was a timber trestle bridge designed by Robert Nicholson, 80 feet high and 770 feet long and it crossed the river between Bebside and Bedlington. In 1930 the London and North Eastern Railway had the old bridge replaced by the present iron bridge at a cost of £55,290. Coal was the main traffic over the line but passengers were also carried from early days, the local station being in the part of town known as Bedlington Station. Passenger traffic to Morpeth via Hepscott over the viaduct ceased in 1950 and to Bedlington, Ashington and Newbiggin in 1964. The viaduct is still in use for freight trains to/from North Blyth and Lynemouth though the Rio Tinto/Alcan plant is to close in 2012.(closed March 2012. Trains to Lynemouth ceased in 2015 when Lynemouth power staion closed for conversion from coal-burning to biomass.).								
Landmark	✓	An important local landmark that can be seen from the A189								
		Conclusion								

Considered appropriate for identification as a non-designated heritage asset as a result of its age, historical association and value as a landmark.

Asset reference	NDHA04	NDHA04								
Asset name	Beulah House, No 123 Bondicarr Terrace									
Asset type	Building ✓ Structure Site/ area Other									
Ownership	Private dwelling									



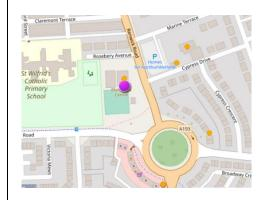


	Assessment of significance								
Designated HA	Х	Lies within the Blyth Bondicar Conservation Area							
Age	\	Late 19 th century							
Rarity	Х								
Aesthetic value	✓	Constructed in brick having rendered finish with stone detailing for cills, architraves and quoins it is a surviving example of a late Victorian villa. Architecturally it comprises pitched tile roof; bay windows and a portico entrance. Its formal elevation faces Marine Terrace having generous garden frontage enclosed by fencing							
Group value	✓	A defining characteristic of the row of properties in which the site sits lies within the way the attractive frontages are presented to Marine Terrace, aided by the distinctive building line and imposing scale of the properties with newer additions reflecting the origins of the earlier residences built for the more affluent members of Blyth's society during the late 19 th Century.							
Archaeological	Х								
Historical ass.	✓	Originally a dwelling, it was understood to have been used during the interwar period as a Women's Centre and then maternity hospital. Planning permission was granted in the early 2000s fir conversion to a residential dwelling.							
Landmark	Х								

Conclusion

Considered appropriate for identification as a non-designated heritage asset as a result of its age, aesthetic value, group value, historical associations and as a landmark.

Asset reference	NDHA05							
Asset name	Blyth Civid	Blyth Civic Centre						
Asset type	Building	✓	Structure		Site/ area		Other	
Ownership	Northumberland County Council							





		Assessment of significance			
Designated HA	Х				
Age	✓	1926			
Rarity	Х				
Aesthetic value	Х				
Group value	Х				
Archaeological	Х				
Historical ass.	√	Former Cowpen and Crofton Miners Welfare which had been the social centre for the mining community – paid for by subscriptions deducted from the wages of miners. The former Blyth Valley Borough Council bought the building and created a civic centre which was officially opened in 1990 by Neil Kinnock MP, the leader of the Labour Party.			
Landmark	√	In important local landmark.			
Conclusion					

Considered appropriate for identification as a non-designated heritage asset as a result of its age, historical association and its value as a landmark.

Asset reference	NDHA06							
Asset name	Blyth and	Blyth and Tyne, 38 Regent Street						
Asset type	Building	✓	Structure		Site/ area		Other	
Ownership	Trust Inns							





Assessment of significance					
Designated HA	Х				
Age	✓	19 th century			
Rarity	Х				
Aesthetic value	✓	Elaborate tiled façade at ground floor level. An attractive building which utilises a mixture of materials. Retains much of its original appearance.			
Group value	Х				
Archaeological	Х				
Historical ass.	✓	Purpose built public house. Named after the Blyth and Tyne Railway Company which built the original rail link from Blyth to Newcastle			
Landmark	Х				

Conclusion

Considered appropriate for identification as a non-designated heritage asset as a result of its age, aesthetic value and historical associations.

Asset reference	NDHA07						
Asset name	Blyth Harb	Blyth Harbour Defence Post					
Asset type	Building	Building Structure ✓ Site/ area Other					
Ownership	Port of Blyth						

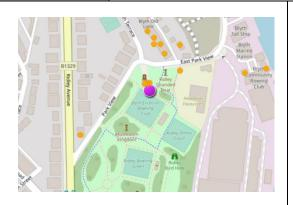




Assessment of significance						
Designated HA	Х					
Age	✓	Second world war				
Rarity	✓	A rare example of a surviving defence post				
Aesthetic value	Х					
Group value	Х					
Archaeological	Х					
Historical ass.	\	Surviving [Second World War] defence post located close to the south pier. This was built like a huge pillbox to accommodate an officer and his staff in charge of this important port which served as a submarine base, as well as coal exporting port.				
Landmark	Х					
Conclusion						

Considered appropriate for identification as a non-designated heritage asset as a result of its age, rarity and historical association.

Asset reference	NDHA08							
Asset name	Boer War N	Boer War Memorial, Ridley Park						
Asset type	Building Structure ✓ Site/ are				Site/ area		Other	
Ownership	Northumberland County Council							

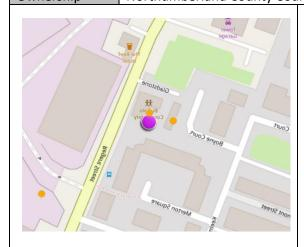




	Assessment of significance						
Designated HA	Х						
Age	✓	1903 – moved to Ridley Park in 1950					
Rarity	Х						
Aesthetic value	х						
Group value	Х						
Archaeological	Х						
Historical ass.	✓	The celtic cross in Ridley Park, Blyth, is a memorial to the 6 local service men who lost their lives in the Second Boer War (1899-1902). It is situated next to the First World War memorial (which is grade II listed) at the north-west corner of the park. The monument was originally located at the junction of Bridge Street and Freehold Street. It was designed by Morrison and McLean of Gateshead, and was unveiled on the 22nd of July 1903 by Lord Ridley.[1] The monument was moved to Ridley Park in 1950.					
Landmark	х						
	Conclusion						

Considered appropriate for identification as a non-designated heritage asset as a result of its age and historical associations.

Asset reference	NDHA09							
Asset name	Buffalo Co	Buffalo Community Centre, 55 Regent Street						
Asset type	Building	✓	Structure		Site/ area		Other	
Ownership	Northumb	Northumberland County Council						

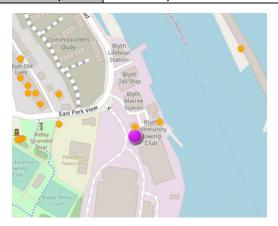




		Assessment of significance
Designated HA	х	
Age	✓	19 th century
Rarity	Х	
Aesthetic value	✓	An attractive Victorian building which is isolated from other similar buildings in the town as the original terraces which this building served were demolished in the 1930s
Group value	Х	
Archaeological	Х	
Historical ass.	✓	Originally a public house (The Red Bull, later renamed the Buffalo Inn), rebuilt in 1899. The community group was established in 1974 as the Cowpen Quay Community Association. The community centre has grown from a small group of mothers who, in 1974, set up a youth club in St John's Hall.
Landmark	✓	A landmark not only in appearance but also as a community hub
		Conclusion

Considered appropriate for identification as a non-designated heritage asset as a result of its age, aesthetic value, historical associations and its value as a landmark.

Asset reference	NDHA10							
Asset name	Building n	Building north of Harbour Offices, Quay Road						
Asset type	Building	✓	Structure		Site/ area		Other	
Ownership	Port of Blyth							

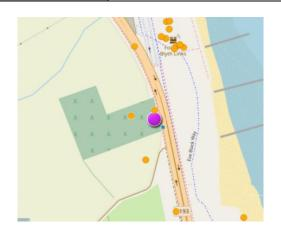




		Assessment of significance
Designated HA	Х	Adjacent to the Blyth Heritage Conservation Area
Age	✓	1920s
Rarity	Х	
Aesthetic value	Х	
Group value	Х	
Archaeological	Х	
Historical ass.	>	Site of the former Elfin Submarine Base (used in WWI and WWII). The building itself was built in the 1920s possibly as a shipping agents office or part of the coastguard station. It is a rare survivor of Blyth's maritime history.
Landmark	Х	

Considered appropriate for identification as a non-designated heritage asset as a result of its age and historical association.

Asset reference	NDHA11							
Asset name	Chapel of	Chapel of Ease, Links Road						
Asset type	Building	✓	Structure		Site/ area		Other	
Ownership	Northumb	Northumberland County Council						

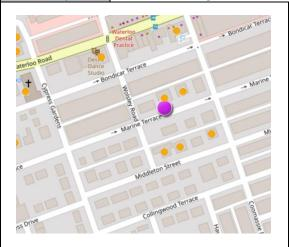




Assessment of significance						
Designated HA	Х	Adjacent to the Blyth Submariners War Memorial which is grade II listed				
Age	√	Victorian				
Rarity	\	A rare municipal building – a chapel of rest rather than a church				
Aesthetic value	\	Attractive building				
Group value	Х					
Archaeological	Х					
Historical ass.	✓	Two chapels used by different denominations.				
Landmark	\	Very prominent in the street-scene				
Conclusion						

Considered appropriate for identification as a non-designated heritage asset as a result of its age, rarity, aesthetic value, historical association and value as a landmark.

Asset reference	NDHA12								
Asset name	Coquetda	Coquetdale House, Marine Terrace							
Asset type	Building	✓	Structure		Site/ area		Other		
Ownership	Private dv	Private dwelling							

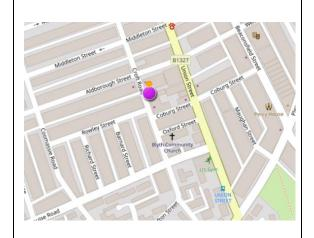




		Assessment of significance
Designated HA	Х	Lies within the Blyth Bondicar Terrace Conservation Area
Age	✓	19 th century
Rarity	Χ	
Aesthetic value	✓	Retains much of its original Victorian appearance.
Group value	✓	With Fairholme
Archaeological	Х	
Historical ass.	✓	This and the neighbouring house of Fairholme, Marine Terrace, Blyth are some of the more detached houses that were constructed for the increasing well-off professionals of Blyth at the turn of the 20th century.
Landmark	Х	

Considered appropriate for identification as a non-designated heritage asset as a result of its age, aesthetic value, group value and historical association.

Asset reference	NDHA13	NDHA13							
Asset name	Old Coope	Old Cooperative, 47 Croft Road							
Asset type	Building	✓	Structure		Site/ area		Other		
Ownership	Crown Carpets								





Assessment of significance							
Designated HA	Х						
Age	✓	1924					
Rarity	Х						
Aesthetic value	✓	An attractive building within the streetscene					
Group value	Х						
Archaeological	Х						
Historical ass.	\	The Cowpen and Croft Cooperative					
Landmark	Х						

Considered appropriate for identification as a non-designated heritage asset as a result of its age, aesthetic value and historical association.

Asset reference	NDHA14							
Asset name	Customs I	Customs House and Old Chandlery, 32 Ridley Street						
Asset type	Building	✓	Structure		Site/ area		Other	
Ownership	Blyth Star	Blyth Star Enterprises						

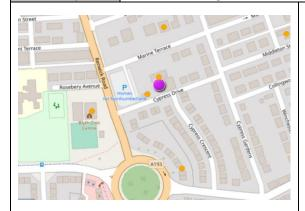




		Assessment of significance
Designated HA	х	Within the Blyth Heritage Conservation Area
Age	✓	Built in 1880
Rarity	Х	
Aesthetic value	✓	The Blyth Heritage Conservation Area Character Appraisal highlights that the Customs House is a key building within the conservation area. Brick built, neo classic design with twin triangular pediments creating a balanced front elevation. The heavily modelled dentil courses and deep reveals to the windows create robust texture and interest. The corroded datestone with its royal insignia adds a touch of Baroque to the façade.
Group value	х	
Archaeological	х	
Historical ass.	√	Constructed when the town was one of the busiest ports in Britain. Customs men are known to have been at the harbour as early as 1673.
Landmark	√	An imposing building in the local scene
		Conclusion

Considered appropriate for identification as a non-designated heritage asset as a result of its age, aesthetic value, historical association and as a landmark.

Asset reference	NDHA15								
Asset name	Dinsdale I	Dinsdale House, Marine Terrace							
Asset type	Building	✓	Structure		Site/ area		Other		
Ownership	Private dv	Private dwelling							





		Assessment of significance
Designated HA	Х	Within Blyth Bondicar Terrace Conservation Area
Age	✓	Edwardian - 1899
Rarity	Х	
Aesthetic value	✓	Large attractive villa constructed of smooth red facing brickwork complimented with ornamental granite dressings. Makes a positive contribution to the street-scene.
Group value	Х	
Archaeological	Х	
Historical ass.	✓	Originally built as a private family home for the Thompson Family, of Red Stamp Stores (well known in the North East until 1972).
Landmark	Х	

Considered appropriate for identification as a non-designated heritage asset as a result of its age, aesthetic value and historical association.

Asset reference	NDHA16								
Asset name	Fairholme	Fairholme, 46 Marine Terrace							
Asset type	Building	✓	Structure		Site/ area		Other		
Ownership	Private dwelling								





		Assessment of significance
Designated HA	Х	Within Blyth Bondicar Terrace Conservation Area
Age	✓	Late 19 th century
Rarity	Х	
Aesthetic value	✓	One of a number of detached houses built as part of the overall terrace. A building possessing some historic value, retaining much of its original appearance.
Group value	Х	
Archaeological	Х	
Historical ass.	Х	
Landmark	Х	

Asset reference	NDHA17								
Asset name	23-31 Brid	23-31 Bridge Street							
Asset type	Building	✓	Structure		Site/ area		Other		
Ownership	TBC								





		Assessment of significance
Designated HA	Х	Within the Blyth Central Conservation Area
Age	✓	1901
Rarity	Х	
Aesthetic value	✓	Pair of pleasant, well proportioned, classical style bright red brick-built buildings that have subtle details, such as the brick piers and frames beside and below the window openings together with more demonstrative features like the stone scrolled pediment which raises the eaves over the brick piers and the flattened patera motif that apparently supports the first floor central window on 25/27.
Group value	Х	
Archaeological	Х	
Historical ass.	✓	Originally built as a doctors house
Landmark	Χ	

Considered appropriate for identification as a non-designated heritage asset as a result of its age, aesthetic value and historical association.

Asset reference	NDHA18							
Asset name	Herron's J	Herron's Jewellers, 66 Regent Street						
Asset type	Building	✓	Structure		Site/ area		Other	
Ownership	J Herron & Son							





Assessment of significance						
Designated HA	Х					
Age	✓	Victorian				
Rarity	✓	Retains its original shopfront				
Aesthetic value	✓	Attractive building				
Group value	Х					
Archaeological	х					
Historical ass.	✓	The family jewellers was established in 1841				
Landmark	✓	An important building in the wider streetscene				
Conclusion						

Considered appropriate for identification as a non-designated heritage asset as a result of its age, rarity, aesthetic value, historical association and as a landmark building.

Asset reference	NDHA19								
Asset name	Keelman's	Keelman's House, Summers Street							
Asset type	Building	✓	Structure		Site/ area		Other		
Ownership	Johnnie Jo	Johnnie Johnson Housing							





		Assessment of significance
Designated HA	Х	
Age	✓	1913
Rarity	Х	
Aesthetic value	✓	Plain but substantial early 20 th century commercial building which makes a positive contribution to the streetscene
Group value	Х	
Archaeological	Х	
Historical ass.	✓	Former warehouse, now flats. Was at one time the home of the Redheads Sweet Factory. The factory was built by James Marshall another confectioner. Evidently Marshall had premises next to what is now Keelmans House which burned down during the construction of the building.
Landmark	Х	

Considered appropriate for identification as a non-designated heritage asset as a result of its age, aesthetic value and historical association.

Asset reference	NDHA20								
Asset name	Library, 20	Library, 20 Bridge Street							
Asset type	Building	✓	Structure		Site/ area		Other		
Ownership	Northumb	Northumberland County Council							





		Assessment of significance				
Designated HA	Х	Within the Blyth Central Conservation Area				
Age	\	1882				
Rarity	Х					
Aesthetic value	✓	Constructed of brick with a slate roof. It is highly ornate, built in a				
	•	subdued High Gothic Style. Has a Flemish clock tower				
Group value	Х					
Archaeological	Х					
Historical ass.		Built as a Mechanics Institute. Includes blue commemorative plaque to				
		Aaron Walton who was Mayor of Blyth on 11 occasions, Chairman of Blyth				
	✓	Library, Councillor and Alderman given the Honorary Freedom of the				
		Borough in 1960, Blyth Spartans Club President.				
		He died at home in Marine Terrace.				
Landmark	✓	A building of distinction and authority				
Conclusion						

Considered appropriate for identification as a non-designated heritage asset as a result of its age, aesthetic value, historical association and as a landmark building.

Asset reference	NDHA21	NDHA21								
Asset name	Lifeboat S	Lifeboat Station, Quay Road								
Asset type	Building	Building ✓ Structure Site/ area Other								
Ownership	Port of Bly	/th								

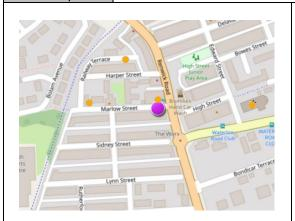




		Assessment of significance				
Designated HA	Х					
Age	✓	1920				
Rarity	Х					
Aesthetic value	Х					
Group value	Х					
Archaeological	Х					
Historical ass.	✓	A lifeboat station was established in Blyth in 1826. In 1920 it was adapted for a motor lifeboat. The lifeboat station has now relocated to the north of the site and the former lifeboat station is now used as a conference room.				
Landmark	Х					
	Conclusion					

Considered appropriate for identification as a non-designated heritage asset as a result of its age and historical association.

Asset reference	NDHA22									
Asset name	Marlow Lo	Marlow Lodge, Marlow Street								
Asset type	Building	✓	Structure		Site/ area		Other			
Ownership	TBC									





	Assessment of significance							
Designated HA	Х							
Age	✓	1880s or 1890s						
Rarity	Х							
Aesthetic value	✓	It is an attractive, well-built building located in a prominent location.						
Group value	Х							
Archaeological	Х							
Historical ass.	√	With the Sydney family who were an important family in the area						
Landmark	Х							

Considered appropriate for identification as a non-designated heritage asset as a result of its age, aesthetic value and historical association.

Asset reference	NDHA23	NDHA23								
Asset name	Newsham	Newsham Station Masters House								
Asset type	Building	Building ✓ Structure Site/ area Other								
Ownership	Private dw	/ellin	g							





		Assessment of significance
Designated HA	Х	
Age	✓	19 th century
Rarity	✓	Not many similar properties now exist
Aesthetic value	Х	
Group value	Х	
Archaeological	Х	
Historical ass.	✓	This building is the last physical remnant of the railway station in Newsham, built as the station masters house.
Landmark	Х	
		Construion

Considered appropriate for identification as a non-designated heritage asset as a result of its age, rarity and historical association.

Asset reference	NDHA24	NDHA24								
Asset name	10 Park Vi	10 Park View								
Asset type	Building	Building ✓ Structure Site/ area Other								
Ownership	Private dv	/ellin	g							





Assessment of significance Designated HA Х 1890-1900 Age Rarity Х Aesthetic value Dwelling, with prominent 'Mansard' clay-tiled roof with rolled overhanging eaves details, rendered walls. Original arched windows with attractive leaded and stained glass designs; central, projecting roof extension, above forward projecting ground floor extension, terminating in crenellated 1st floor balcony. Tall twin, symmetrical chimney stacks. Group value Х Archaeological Χ Historical ass. Х Landmark Х

Conclusion

Asset reference	NDHA25	NDHA25									
Asset name	18 Bridge	18 Bridge Street									
Asset type	Building	Building ✓ Structure Site/ area Other									
Ownership	Poundstre	Poundstretcher Ltd									





		Assessment of significance				
Designated HA	Х	Within the Blyth Central Conservation Area				
Age	✓	1890s				
Rarity	Х					
Aesthetic value	1	Arranged symmetrically in the frontage to Bridge Street. This was designed				
	•	as a specific shop, with warehouses to the rear.				
Group value	х					
Archaeological	Х					
Historical ass.	✓	Former Hedley Youngs store which was once the grandest and largest shops in Blyth. It opened in 1896 and the one stop shop was a key part of life in Blyth for many years and penny tokens from the shop are still popular collectors items.				
Landmark	✓	A prominent building with a large street frontage.				
	Conclusion					

Considered appropriate for identification as a non-designated heritage asset as a result of its age, aesthetic value, historical association and as a landmark building.

Asset reference	NDHA26									
Asset name	24 Bridge	24 Bridge Street								
Asset type	Building	Building ✓ Structure Site/ area Other								
Ownership	Framewor	Frameworks								





		Assessment of significance				
Designated HA	Х	Within the Blyth Central Conservation Area				
Age	✓	Victorian				
Rarity	Х					
Aesthetic value	✓	The conservation area character appraisal highlights that the building is an extremely attractive stone-fronted building with a recessed west end constructed in brick. It is designed in Classic style with a stripped renaissance order. The stone front is applied to a brick building that wraps around the back, probably the Manager's house. Early photographs show the first floor brick bay on the west elevation continuing through to the ground floor. This was removed to insert the shop front.				
Group value	х					
Archaeological	Х					
Historical ass.	✓	Former gas board office				
Landmark	✓	Prominent location				
	Conclusion					

Considered appropriate for identification as a non-designated heritage asset as a result of its age, aesthetic value, historical association and as a landmark.

Asset reference	NDHA27	NDHA27								
Asset name	4 Bridge S	4 Bridge Street								
Asset type	Building	Building ✓ Structure Site/ area Other								
Ownership	TBC									





	Assessment of significance								
Designated HA	х								
Age	✓	Dated 1937							
Rarity	✓	A rare Art Deco building within the town							
Aesthetic value	~	Upper floor clad in cream clay tiles. Ornamental side pilasters with fluted detailing. Ground floor modern. Upper floor windows, probably later replacements. Above ground floor, a rare Art Deco survival in Blyth, adding to the town's architectural heritage.							
Group value	Х								
Archaeological	Х								
Historical ass.	Х								
Landmark	x								

Asset reference	NDHA28	NDHA28									
Asset name	41 Waterl	41 Waterloo Road									
Asset type	Building	✓	Structure		Site/ area		Other				
Ownership	TBC										





Assessment of significance								
Designated HA	Х	Lies within the Blyth Bondicar Conservation Area						
Age	✓	Victorian						
Rarity	Х							
Aesthetic value Stone-fronted building, of three storeys, plus attic; five bays wide. floor: Original Victorian shop-front with six arched windows in projection, two side entrances (probably originally a public house) marble pilasters each side of both entrances. Middle three bays w windows, forward projecting beneath ornamental gable with rowindow, ornamental cornice; outer side windows narrow; slate rotall stone stacks visible. Original timber framed sliding sashes								
Group value	Х							
Archaeological	Х							
Historical ass.	Х							
Landmark	✓	Prominent within the streetscene						
	Conclusion							

Considered appropriate for identification as a non-designated heritage asset as a result of its age, aesthetic value and as a landmark building.

Asset reference	NDHA29									
Asset name	43 Waterl	43 Waterloo Road								
Asset type	Building	Building ✓ Structure Site/ area Other								
Ownership	Lloyds Bar	nking	Group							





		Assessment of significance						
Designated HA	gnated HA x Lies within the Blyth Bondicar Conservation Area							
Age	✓	1896						
Rarity	Х							
Aesthetic value	~	An elaborate late 19th century building, dated 1896 on the pediment above the gable. This is now given to be a bank building. The bank has modernised the ground floor parts of the building, but the upper storey has been altered little.						
Group value	х							
Archaeological	Х							
Historical ass.	Х							
Landmark	✓	A highly ornate building, very visible in the street-scene.						
Conducion								

Considered appropriate for identification as a non-designated heritage asset as a result of its age, aesthetic value and as a landmark building.

Asset reference	NDHA30										
Asset name	62 Regent	62 Regent Street									
Asset type	Building	✓	Structure		Site/ area		Other				
Ownership	Eagle Road	d Ser	vices Ltd								





	Assessment of significance							
Designated HA	Х							
Age	✓	1898						
Rarity	Х							
Aesthetic value	√	A predominantly brick-built, late 19th century commercial building of six bays wide. All ground floor entirely modern shop-front. Elevation fronting B1329 with two elaborate triangular gables with inset date plaques; smaller ornamental gable mid way. All 1st floor windows original sashes, with 12-pane upper and single pane lower casements; three stone string courses within 1st floor. Slate roof						
Group value	Х							
Archaeological	Х							
Historical ass.	Х							
Landmark	\	A distinctive and prominent building in the street-scene.						
Conclusion								

Considered appropriate for identification as a non-designated heritage asset as a result of its age, aesthetic value and as a landmark building.

Asset reference	NDHA31										
Asset name	Tweed Ho	Tweed House, 72 Middleton Street									
Asset type	Building	Building ✓ Structure Site/ area Other									
Ownership	Private dv	vellin	g								





Assessment of significance								
Designated HA	Х	Lies within the Blyth Bondicar Conservation Area						
Age	✓	Victorian						
Rarity	Х							
Aesthetic value	√	Tweed House is an attractive Victorian building of strong character which makes a very positive contribution to the conservation area. The red sandstone is at located at various positions including decorative plaques, for the bay windows, the porch canopy and around the corners of the building as quoins.						
Group value	Х							
Archaeological	Х							
Historical ass.	Х							
Landmark	Х							

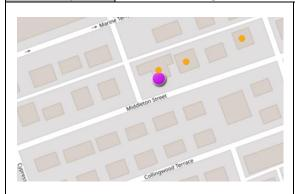
Asset reference	NDHA32										
Asset name	Osbourne	Osbourne Villa, 76 Middleton Street									
Asset type	Building	Building ✓ Structure Site/ area Other									
Ownership	Private dv	Private dwelling									





	Assessment of significance								
Designated HA x Lies within the Blyth Bondicar Conservation Area									
Age	✓	Victorian							
Rarity	Х								
Aesthetic value	✓	Osborne Villa is an attractive Victorian building of strong character which makes a positive contribution to the conservation area.							
Group value	Х								
Archaeological	Х								
Historical ass.	Х								
Landmark	Х								

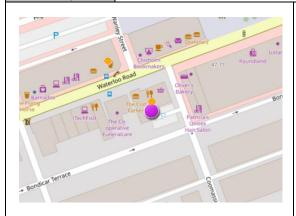
Asset reference	NDHA33									
Asset name	78 Middle	78 Middleton Street								
Asset type	Building	Building ✓ Structure Site/ area Other								
Ownership	Private dv	/ellin	g							





Assessment of significance								
Designated HA	Х	Lies within the Blyth Bondicar Conservation Area						
Age	✓	Victorian						
Rarity	Х							
Aesthetic value	✓	Attractive Victorian building of strong character which makes a positive contribution to the conservation area.						
Group value	Х							
Archaeological	Х							
Historical ass.	Х							
Landmark	Х							
Conclusion								

Asset reference	NDHA34	NDHA34									
Asset name	79 Waterl	79 Waterloo Road									
Asset type	Building	✓	Structure		Site/ area		Other				
Ownership	TBC										





	Assessment of significance						
Designated HA	Х	Lies within the Blyth Bondicar Conservation Area					
Age	✓	Victorian					
Rarity	Х						
Aesthetic value	✓	Makes a positive contribution to the conservation area.					
Group value	Х						
Archaeological	Х						
Historical ass.	✓	This was originally Waterloo Villa - one of the larger detached villa houses that were built in the area for the professional classes of Blyth. To this has been added a series of modern shop buildings and the building itself also modified.					
Landmark	Х						
Conclusion							

Considered appropriate for identification as a non-designated heritage asset as a result of its age, aesthetic value and historical association.

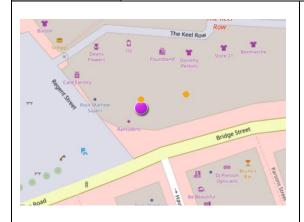
Asset reference	NDHA35	NDHA35									
Asset name	1-4 Bath 1	1-4 Bath Terrace									
Asset type	Building	✓	Structure		Site/ area		Other				
Ownership	TBC										





		Assessment of significance
Designated HA	Х	Within the Blyth Heritage Conservation Area
Age	\	Late 19 th century
Rarity	Х	
Aesthetic value	√	Terrace of houses, three storeys including attics, in brick, with stone detailing. All four houses with two storey, flat-roofed, canted bay windows, beneath moulded cornices. Each house with one gable roof dormer; slate roofs; two large brick chimney stacks shared between each pair of houses. All with original Victorian or replacement timber-framed one-over-one sash windows.
Group value	✓	Bath Terrace includes probably the oldest group of houses in Blyth
Archaeological	Х	
Historical ass.	Х	
Landmark	Х	

Asset reference	NDHA36	NDHA36									
Asset name	1-7 Bridge	1-7 Bridge Street									
Asset type	Building	✓	Structure		Site/ area		Other				
Ownership	TBC										





	Assessment of significance							
Designated HA	Х	Within the extension to the Blyth Central Conservation Area						
Age	✓	Late 19 th and early 20 th century						
Rarity	Х							
Aesthetic value	Х							
Group value	Х							
Archaeological	Х							
Historical ass.	√	The conservation character appraisal explains that this part of Bridge Street was included as it forms part of the linear extension of the historic commercial centre towards Cowpen Quay. It led to the Victorian railway station. The side of number 3 has been used as the base for a painted advertisement selling a brand of matches. The date of this painting is unknown, but it appears to have faded through time.						
Landmark	Х							
Conclusion								

Considered appropriate for identification as a non-designated heritage asset as a result of its age and historical association.

Asset reference	NDHA37	NDHA37									
Asset name	1-8 Quays	-8 Quayside House, Sussex Street									
Asset type	Building	✓	Structure		Site/ area		Other				
Ownership	TBC										





		Assessment of significance				
Designated HA	Х					
Age	✓	Early 20 th century				
Rarity	√	A rare survivor from Blyth's shipping, warehousing and industrial history. Now converted into apartments.				
Aesthetic value	√	Three storeys high and with a double pitched roof, its design is relatively austere with little ornamentation other that the brick pilasters that contain the recessed window bays. However, the simplicity of the design probably reflects the style of building that would have proliferated throughout the area.				
Group value	Х					
Archaeological	Х					
Historical ass.	✓	It bears faded painted lettering for the Blyth and Tyne Brewery Co Ltd which occupied the building.				
Landmark	√	Large, imposing building				
	Conclusion					

Considered appropriate for identification as a non-designated heritage asset as a result of its age, rarity, aesthetic value, historical association and as a landmark building.

Asset reference	NDHA38	NDHA38										
Asset name	14-17 Bat	14-17 Bath Terrace										
Asset type	Building	✓	Structure		Site/ area		Other					
Ownership	Private dw	Private dwellings										





	Assessment of significance								
Designated HA	Х	Within the Blyth Heritage Conservation Area							
Age	\	1920s							
Rarity	Х								
Aesthetic value	✓	Terrace of cottages in the garden cottage style, two storeys, ground floor in brick, 1st floor rendered. Most of terraces, with ground floor lean-to open porches incorporating ground floor bay windows. Important to the character of this part of the conservation area.							
Group value	✓	A further addition to the original part of Bath Terrace in the 1920s.							
Archaeological	Х								
Historical ass.	Х								
Landmark	Х								

Asset reference	NDHA39	NDHA39										
Asset name	2-12 Unio	2-12 Union Street										
Asset type	Building	✓	Structure		Site/ area		Other					
Ownership	TBC											





		Assessment of significance		
Designated HA	х	Within the Blyth Central Conservation Area		
Age	✓	19 th century		
Rarity	х			
Aesthetic value	✓	The relatively modest but careful use of high quality materials; brick and stone and the repeated use of architectural details such as the terracotta string courses, the moulded brick cornices and the stone cills and lintels combined with the survival of almost all of the original good-quality softwood (Baltic pine – very fine grained) windows all contribute to the townscape quality of this building. There has been the unfortunate loss of original historic shopfronts although some features such as pilasters may survive below later cladding. Important part of the character and appearance of this part of the conservation area.		
Group value	Х			
Archaeological	х			
Historical ass.	✓	Important part of the historic significance defining a key period of development of the town.		
Landmark	х			
Conclusion				

Considered appropriate for identification as a non-designated heritage asset as a result of its age, aesthetic value and historical association.

Asset reference	NDHA40								
Asset name	2-6 Sussex Street								
Asset type	Building	✓	Structure		Site/ area		Other		
Ownership	John Grenfell and Son								





		Assessment of significance
Designated HA	Х	
Age	✓	Late 19 th century
Rarity	Х	
Aesthetic value	Х	
Group value	Х	
Archaeological	Х	
Historical ass.	✓	The buildings combine ground floor shops with first floor accommodation for the shopkeepers. These retain original or early features of some of the earlier shops.
Landmark	Х	

Considered appropriate for identification as a non-designated heritage asset as a result of its age and historical association.

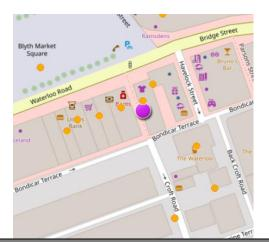
Asset reference	NDHA41								
Asset name	21-25 Waterloo Road								
Asset type	Building	✓	Structure		Site/ area		Other		
Ownership	TBC								





		Assessment of significance		
Designated HA	Х	Within the Blyth Central Conservation Area		
Age	✓	Late 19 th / early 20 th century		
Rarity	Х			
Aesthetic value	√	Prominent in the streetscen – possibly built as two semi-detached houses. The character appraisal explains that the buildings provides a robust and attractive eastern anchor to the street. Following an Edwardian Free Classic approach with its Palladian style window surrounds, the first floor cills being supported on brackets that break through the stone string course. The second floor windows of six over six pane double hung sliding sash (number 25) are unusual in the commercial centre, the remainder being two pane double sliding sash with some modern replacements.		
Group value	Х			
Archaeological	Х			
Historical ass.	Х			
Landmark	Х			
Conclusion				

Asset reference	NDHA42								
Asset name	27-29 Waterloo Road								
Asset type	Building	✓	Structure		Site/ area		Other		
Ownership	TBC								





Assessment of significance Within the Blyth Central Conservation Area Designated HA Χ Late 19th century ✓ Age A visually unusual building with central clock. Rarity Aesthetic value Red brick and stone. The building is largely symmetrical around a clock face in the Wellington Street front. Group value Х Archaeological Х Historical ass. Χ Landmark Х

Conclusion

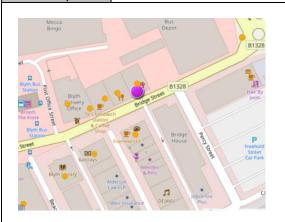
Asset reference	NDHA43								
Asset name	31-35 Waterloo Road								
Asset type	Building	✓	Structure		Site/ area		Other		
Ownership	Boots Properties Limited								





		Assessment of significance		
Designated HA	Х	Within the Blyth Central Conservation Area		
Age	✓	1890s		
Rarity	х			
Aesthetic value	✓	This is formally designed to a clear Edwardian Anglo-Classic style with the eaves mounted balustrade set in front of hipped roofs, raked cornice window frames on the first floor and the banded pilasters. The elevations fronting the main street are brick with granite and sandstone ornamentation. Rustic granite is used as the contrasting material on the pilasters that run through the modern and inept shopfronts to ground level. The Arcade runs between 29 and 31 Waterloo Road to Bondicar Terrace. It is attractive and retains the original blocked-up shopfront frames. The Arcade is architecturally important, of heritage significance, has not suffered from inappropriate modification and is capable of restoration.		
Group value	х			
Archaeological	Х			
Historical ass.	Х			
Landmark	х			
Conclusion				

Asset reference	NDHA44								
Asset name	35-39 Bridge Street								
Asset type	Building	✓	Structure		Site/ area		Other		
Ownership	TBC								





		Assessment of significance
Designated HA	Х	Within the Blyth Central Conservation Area
Age	\	1901
Rarity	Х	
Aesthetic value	✓	A single elaborate building symmetrical around two central doorways. An attractive, well-constructed Edwardian building located in a prominent location.
Group value	Х	
Archaeological	Х	
Historical ass.	Х	
Landmark	Х	

Asset reference	NDHA45							
Asset name	37-39 Waterloo Road							
Asset type	Building	✓	Structure		Site/ area		Other	
Ownership	TBC							





		Assessment of significance
Designated HA	Х	Within the Blyth Central Conservation Area
Age	✓	1890s
Rarity	Х	
Aesthetic value	√	They appear to have been built as two parts of the same scheme, so they are not quite symmetrical. Modern shopfronts obscure the ground floor portions of the building, though the original features can be seen in the upper levels. An ornate property, in a prominent location in the street-scene.
Group value	Х	
Archaeological	Х	
Historical ass.	Х	
Landmark	Х	

Considered appropriate for identification as a non-designated heritage asset as a result of its age and aesthetic value.

Asset reference	NDHA46							
Asset name	62-64 Bridge Street							
Asset type	Building	✓	Structure		Site/ area		Other	
Ownership	R Kirkland							





Assessment of significance						
Designated HA	Х					
Age	✓	19 th century				
Rarity	Х					
Aesthetic value	✓					
Group value	Х					
Archaeological	Х					
Historical ass.	Х					
Landmark	Х					

Considered appropriate for identification as a non-designated heritage asset as a result of its age and aesthetic value.

Asset reference	NDHA47							
Asset name	Oddfellows Arms, 91 Bridge Street							
Asset type	Building	✓	Structure		Site/ area		Other	
Ownership	Oddfellows Arms							





		Assessment of significance							
Designated HA	х								
Age	√	ate 19 th century							
Rarity	Х								
Aesthetic value	✓	It is an elaborate and unusual building with typically odd mixture of High Victorian fashions in architecture. Predominantly red brick with stone detailing; two storeys high, hipped, slate roof. Three bay frontage, with central doorway beneath unusual oriel-style 1st floor window and Dutch roof gable; second Dutch gable to left side, canted above a second entrance. Two prominent brick chimney stacks. Victorian-style replacement modern sash windows.							
Group value	х								
Archaeological	х								
Historical ass.	✓	Rumoured to be a location where soldiers would meet.							
Landmark	Х								
		Conclusion							

Asset reference	NDHA48								
Asset name	Post Offic	Post Office, 21 Bridge Street							
Asset type	Building	✓	Structure		Site/ area		Other		
Ownership	Royal Mail Property and Facilities Solutions								

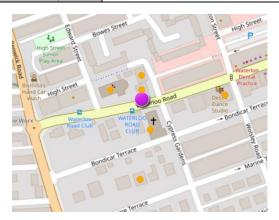




		Assessment of significance							
Designated HA	Х	Within the Blyth Central Conservation Area							
Age	✓	913							
Rarity	х								
Aesthetic value	√	An attractive brick and stone building with the ground floor dominated by Lutyens Classical style large, semi-circular key arched windows. The steeply pitched green slate roof sweeps down to the eaves and is punctured by a pair of Voysey style dormer windows. The combination of stone and brick gives the building a highly decorative appearance.							
Group value	Х								
Archaeological	х								
Historical ass.	✓	Purpose built as a post office							
Landmark	✓	Prominent corner position							
		Conclusion							

Considered appropriate for identification as a non-designated heritage asset as a result of its age, aesthetic value, historical association and as a landmark building.

Asset reference	NDHA49								
Asset name	Presbyter	Presbytery to the Church of Our Lady and Saint Wilfrid, Waterloo Road							
Asset type	Building	✓	Structure		Site/ area		Other		
Ownership	Diocese of Hexham and Newcastle								





		Assessment of significance			
Designated HA	Х				
Age	\	Mid-19 th century			
Rarity	Х				
Aesthetic value	>	A predominantly red brick, three storey building (including attics), with stone ornamentation and door and window detailing. Tall, hipped roof, clad in slate tiles.			
Group value	Х				
Archaeological	Х				
Historical ass.	✓	Originally a nunnery			
Landmark	Х				
Conclusion					

Asset reference	NDHA50								
Asset name	Prince of Wales, Waterloo Road								
Asset type	Building	✓	Structure		Site/ area		Other		
Ownership	Trust Inns								





		Assessment of significance			
Designated HA	Х				
Age	✓	1899			
Rarity	Х				
Aesthetic value	√	Corner building with main entrance on corner; ground floor render, 1 st floor red brick. Six bays wide on front, modern upvc windows. Slate roof. Stone string courses between floors, with projecting dentil course beneath eaves. Stone sign on corner gable above 1st floor with "Prince of Wales, 1899", beneath stone carving of Prince of Wales feathers. Tall central brick stack.			
Group value	Х				
Archaeological	Х				
Historical ass.	Х				
Landmark	\	A landmark building located in a prominent corner plot.			
Conclusion					

Considered appropriate for identification as a non-designated heritage asset as a result of its age, aesthetic value and as a landmark building.

Asset reference	NDHA51							
Asset name	Former Sa	Former Saint Wilfrid's Infant School, Arthur Street						
Asset type	Building	✓	Structure		Site/ area		Other	
Ownership	Diocese of Hexham and Newcastle							





		Assessment of significance			
Designated HA	Х				
Age	✓	Mid 19 th century			
Rarity	Х				
Aesthetic value	✓	A stone-built, Gothic influenced former ecclesiastical building associated with the church of St Wilfred. Six bays wide, with pairs of original sash windows, door in third bay from right (now blocked). Gabled roof, slate clad, with stone water table and kneelers. End gable with 1st floor rose window of five-leaf form, above two pairs of gothic double sash windows.			
Group value	Х				
Archaeological	Х				
Historical ass.	✓	Built as part of the development of Church of Our Lady and St Wilfrid for the rapidly increasing population of Blyth during the 19th century.			
Landmark	Х				
Conclusion					

Asset reference	NDHA52								
Asset name	St Cuthbe	St Cuthbert's Church Hall, Bridge Street							
Asset type	Building	Building ✓ Structure Site/ area Other							
Ownership	Church of England								

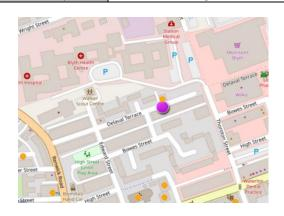




		Assessment of significance					
Designated HA	Х	Within the Blyth Heritage Conservation Area					
Age	✓	1925					
Rarity	Х						
Aesthetic value	✓	Two-storey building predominantly of red brick, with stone detailing, door and window surrounds, and blue brick "diaper" pattern on gables. Five bays long, by two bays wide. Slate roof with stone water tables and kneelers. End gable with 'crenellated' ornamental 1st floor Oriel window. Upper section of gables and Oriel window rendered.					
Group value	х						
Archaeological	х						
Historical ass.	✓	Site of chapel of ease					
Landmark	✓	Prominent building					
Conclusion							

Considered appropriate for identification as a non-designated heritage asset as a result of its age, aesthetic value, historical association and as a landmark building.

Asset reference	NDHA53								
Asset name	Station M	Station Master's House, Delaval Terrace							
Asset type	Building	Building ✓ Structure Site/ area Other							
Ownership	Private dwelling								





Assessment of significance						
Designated HA	Х					
Age	√	1884				
Rarity	√	Last surviving example of Blyth's railway architectural heritage				
Aesthetic value	Х					
Group value	Х					
Archaeological	Х					
Historical ass.	√	Former station masters house				
Landmark	Х					

Asset reference	NDHA54								
Asset name	Steamboa	Steamboat Inn, 87 Bridge Street							
Asset type	Building	✓	Structure		Site/ area		Other		
Ownership	St Clair Veterinary Care								





		Assessment of significance			
Designated HA	Х	Within the Blyth Heritage Conservation Area			
Age	\	1885			
Rarity	Х				
Aesthetic value	>	An elaborate building — attractive, well constructed building with a prominent street frontage. Some excellent quality moulded plaster ceilings in the 1st floor ballrooms.			
Group value	Х				
Archaeological	Х				
Historical ass.	>	Originally opened as the Star and Garter Hotel around 1895 in the (former) commercial centre of Blyth.			
Landmark	✓	Dominant within the streetscene			
Conductor					

Considered appropriate for identification as a non-designated heritage asset as a result of its age, aesthetic value, historical association and as a landmark building.

Asset reference	NDHA55								
Asset name	The Bebsi	The Bebside Inn							
Asset type	Building	✓	Structure		Site/ area		Other		
Ownership	The Bebside Inn								

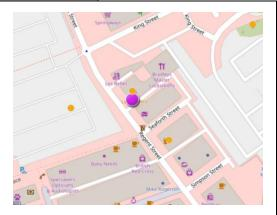




Assessment of significance						
Designated HA	Х					
Age	\	This inn is noted in early mapping of the area				
Rarity	Х					
Aesthetic value	Х					
Group value	Х					
Archaeological	Х					
Historical ass.	Х					
Landmark	х					

Considered appropriate for identification as a non-designated heritage asset as a result of its age.

Asset reference	NDHA56								
Asset name	The Pullm	The Pullman/ Railway Tavern, 42 Regent Street							
Asset type	Building	Building ✓ Structure Site/ area Otl				Other			
Ownership	The Railway Tavern								





		Assessment of significance
Designated HA	Х	
Age	\	19 th century
Rarity		
Aesthetic value	√	Hipped, three storeys (including attic), rendered (brickwork probably), with end painted stone quoin, three bays wide; slate roof, with prominent front elevation gabled dormer window with timber cladding. Two prominent chimney stacks. Forward projecting ground floor with cornice and fascia; central and corner entrances. Modern upvc windows.
Group value	Х	
Archaeological	Х	
Historical ass.	Х	
Landmark	Х	
		Canalysian

Considered appropriate for identification as a non-designated heritage asset as a result of its age and aesthetic value.

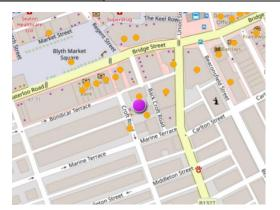
Asset reference	NDHA57								
Asset name	The Top H	The Top House Public House, Marlow Street							
Asset type	Building	✓	Structure		Site/ area		Other		
Ownership	The Top H	The Top House Public House Ltd							





	Assessment of significance							
Designated HA	Х							
Age	✓	Late 19 th century						
Rarity	Х							
Aesthetic value	√	Two storeys; red brick ground floor with rendered 1st floor. Slate roof. Multiple gabled with overhang above timber dentil course. Ground floor original windows with leaded and stained glass top opening lights. Three separate entrances with original doors beneath stone canopies. Timber fascia board and cornice between floors						
Group value	Х							
Archaeological	Х							
Historical ass.	✓	Linked to the colliery and railway						
Landmark	Х							

Asset reference	NDHA58								
Asset name	The Wate	The Waterloo Public House, 17 Bondicar Terrace							
Asset type	Building	✓	Structure		Site/ area		Other		
Ownership	Stonegate	Stonegate Group							



and aesthetic value.



Assessment of significance							
Designated HA	Х						
Age	√	1900					
Rarity	Х						
Aesthetic value	✓	A public house with Arts-and-Crafts styling. Red brick ground floor with rendered upper floor; gabled, slate roof with single visible brick chimney stack, truncated. Overhanging eaves above deep cornice and dentil course. Large, original, multi-paned casement windows. Off-set, canted gable on left, probably adapting to site footprint and road layout; stone string course between floors. Asymmetrically-set main entrance with stone door canopy above. A building which is little changed externally, and making a positive contribution to the street-scene.					
Group value	Х						
Archaeological	х						
Historical ass.	Х						
Landmark	Х						
Conclusion							

Considered appropriate for identification as a non-designated heritage asset as a result of its age

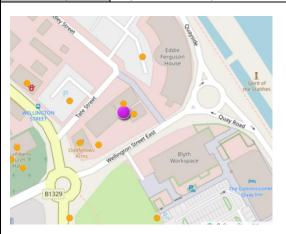
Asset reference	NDHA59								
Asset name	The Wind	The Windmill Public House, Cowpen Road							
Asset type	Building	✓	Structure		Site/ area		Other		
Ownership	TBC								





Assessment of significance							
Designated HA	Х						
Age	\	Late 19 th / early 20 th century					
Rarity	Χ						
Aesthetic value	>	Former public house in Arts and Crafts style. It is a very ornamental mock- Tudor building, retaining most of its original external appearance, and is very prominent in the street-scene.					
Group value	Χ						
Archaeological	Χ						
Historical ass.	✓	Understood to be on the site of a former windmill					
Landmark	Χ						

Asset reference	NDHA60								
Asset name	Former w	Former warehouse, 30 Ridley Street/ 8 Tate Street							
Asset type	Building	✓	Structure		Site/ area		Other		
Ownership	Blyth Star Enterprises								

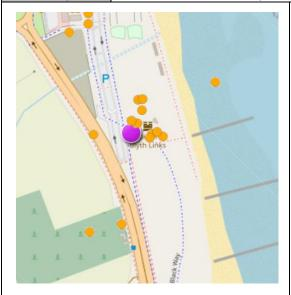




		Assessment of significance			
Designated HA	Х	Within the Blyth Heritage Conservation Area			
Age	✓	Early 20 th century			
Rarity	√	Its importance is elevated by virtue of its rarity and the restored shopfront located on its north east corner			
Aesthetic value	✓	The conservation character appraisal highlights that the building is a remarkably attractive example of a building type that would have been part of the working life of the area. Built in brick, the east elevation is dominated by a substantial Dutch Gable and large arched windows that create a frontage that was designed to impress.			
Group value	Х				
Archaeological	Х				
Historical ass.	✓	Former chandlers/ warehouse			
Landmark	✓	Prominent in the streetscene			
Conclusion					

Considered appropriate for identification as a non-designated heritage asset as a result of its age, rarity, aesthetic value, historical association and as a landmark building.

Asset reference	NDHA61								
Asset name	Fort Hous	Fort House, Links Road							
Asset type	Building	✓	Structure		Site/ area		Other		
Ownership	Northumberland County Council								





		Assessment of significance
Designated HA	Х	Adjacent to the Blyth Battery Scheduled Monument
Age	Х	
Rarity	Х	
Aesthetic value	Х	
Group value	Х	
Archaeological	Х	
Historical ass.	✓	While a modest early 20th century building, the former Warrant Officer's Quarters is intrinsically linked to the World War 1 Coastal Defence complex known collectively as Blyth Battery which is a Scheduled Ancient Monument. The subject building (Fort House) is situated outside the scheduled area.
Landmark	Х	

Asset reference	NDHA62								
Asset name	101 Wate	101 Waterloo Road							
Asset type	Building	✓	Structure		Site/ area		Other		
Ownership	SEND to Learn								





Assessment of significance						
Designated HA	Х	Within the Bondicar Terrace Conservation Area				
Age	✓	19 th century				
Rarity	Х					
Aesthetic value	√	Formally a large residence, now in use as YMCA. On a prominent cornersited position on the crossing with Arthur Street. Two-storeys with multiple bays under hipped slate roof. The classically proportioned building is rendered having stone quoins, moulded architraves and dentil course detailing beneath eaves. The main entrance is flanked by canted bay windows having garden frontage enclosed by a castellated brick wall. Its local significance relates to its early 19th century date and its pleasing architectural composition and it positively contributes to the character of the conservation area.				
Group value	✓	It is situated immediately opposite the Grade II listed Church of Our Lady & St. Winifred and its Presbytery (Locally listed). Collectively the historic buildings make a visually pleasing group.				
Archaeological	Х					
Historical ass.	✓	Potentially one of the earliest dwellings in the street and retaining at least some of its original garden plot.				
Landmark	Х					
Conclusion						